

VISION ZERO IMPLEMENTATION

JANUARY 2022 UPDATE TO PBTSAC

Overview

Preliminary 2021 Crashes

Recent Projects and Campaigns

Upcoming Projects and Campaigns



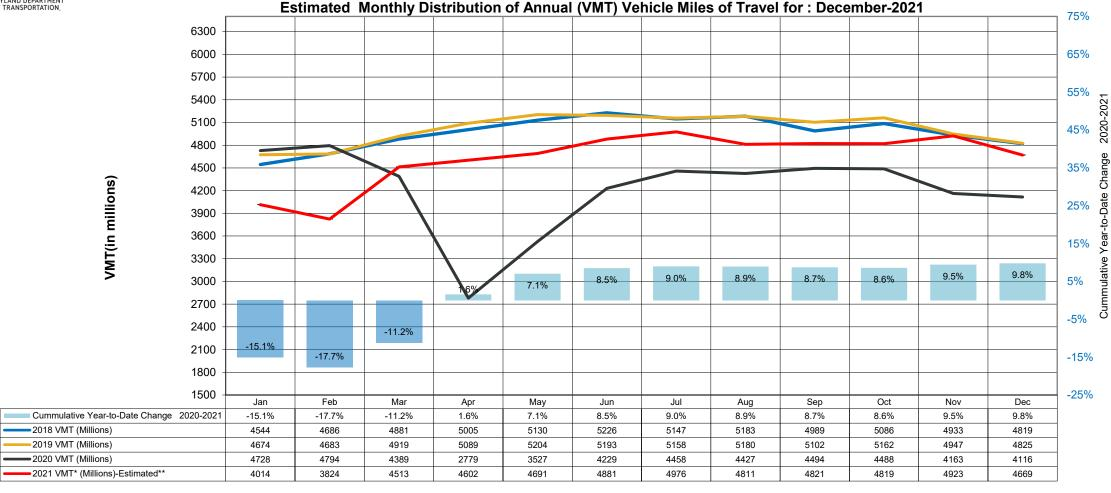
Crash Data

Preliminary 2021 Crash Data



Maryland Traffic Volume





Note on the Data Presented

Roadway Exclusions

The County Government receives crash data from the Maryland State Police (MSP) for the following local police agencies operating in Montgomery County:

- Montgomery County Police (MCPD)
- Rockville City Police Department (RCPD)
- Gaithersburg Police Department (GPD)
- Maryland-National Capital Park Police, Montgomery County (M-NCPPC Police)
- Takoma Park Police (TPPD)

The County Government does <u>not</u> receive data from the following state and federal agencies:

- Maryland State Police (MSP)
- Maryland Transit Authority Police (MTAPD)
- National Park Service Police (NPS PD)

Therefore, the following roadways are excluded from County Government reporting.

- Interstates (I-270, I-370, I-495)
- Intercounty Connector (MD-200)
- National Park Service roads (Clara Barton Parkway and minor access roads)

For final reports covering all roadways, see reporting from the Maryland Department of Transportation – Highway Safety Office at: https://zerodeathsmd.gov/resources/crashdata/



Preliminary 2021 Crash Totals

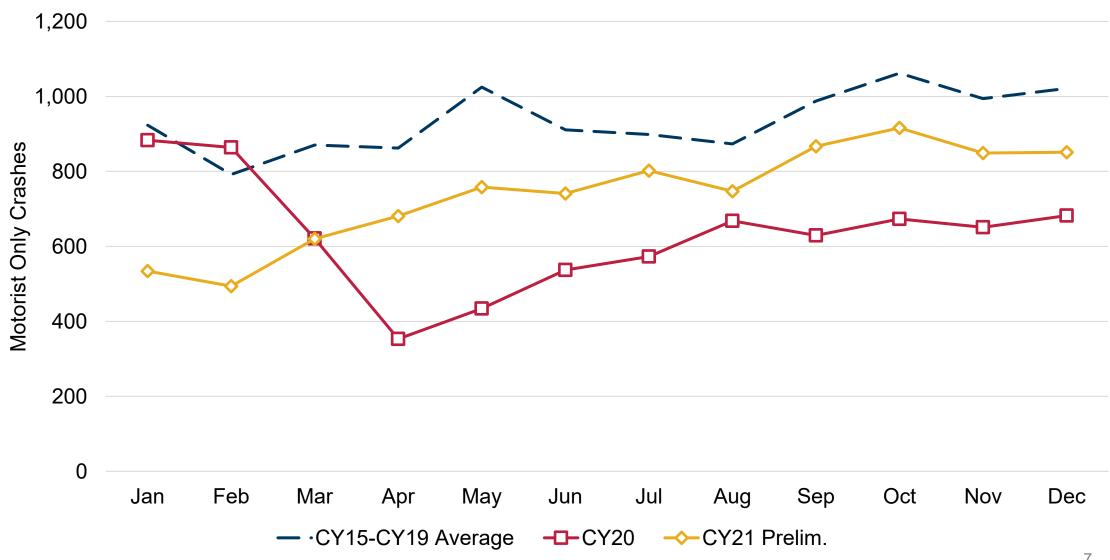
ALL CRASHES	2021 Prelim.	2020	% Change from 2020	2016 – 2019 Avg.	% Change from 2016-2019 Avg.
Cyclists	124	144	-14%	133	-7%
Drivers / Passengers	8,863	7,568	+17%	11,315	-22%
Pedestrians	332	356	-7%	485	-32%
TOTAL	9,319	8,068	+16%	11,933	-22%

FATAL CRASHES	2021 Prelim.	2020	% Change from 2020	2016 – 2019 Avg.	% Change from 2016-2019 Avg.
Cyclists	0	1	-100%	2	-100%
Drivers / Passengers	25	22	+14%	16	+57%
Pedestrians	7	16	-56%	12	-42%
TOTAL	32	39	-18%	30	+4%

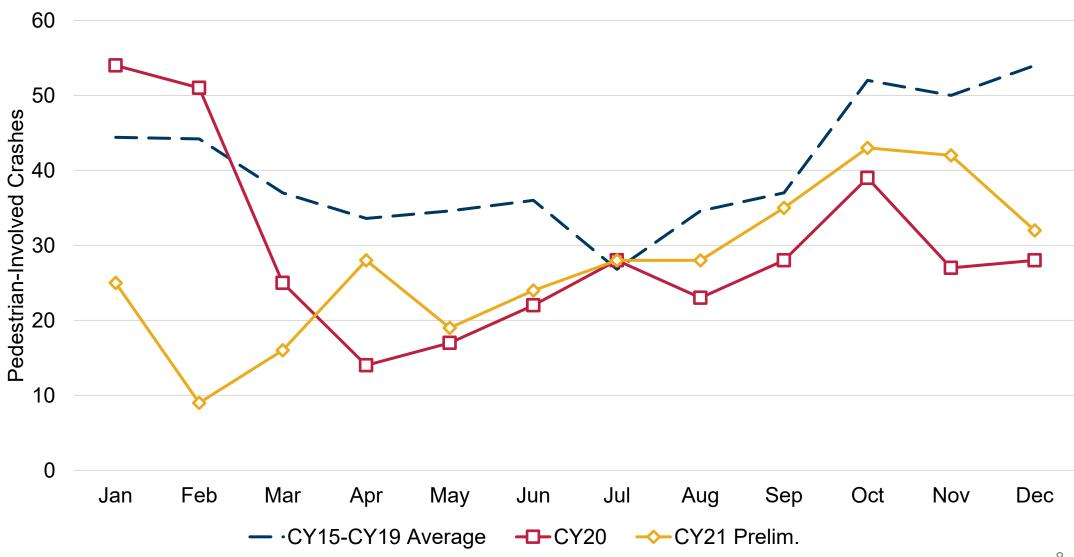
NOTES:

- Red Text = The number is preliminary and subject to change. 2021 cases are still being closed out.
- Includes reports from MCPD, RCPD, GCPD, M-NCPPC Police, and TPPD.

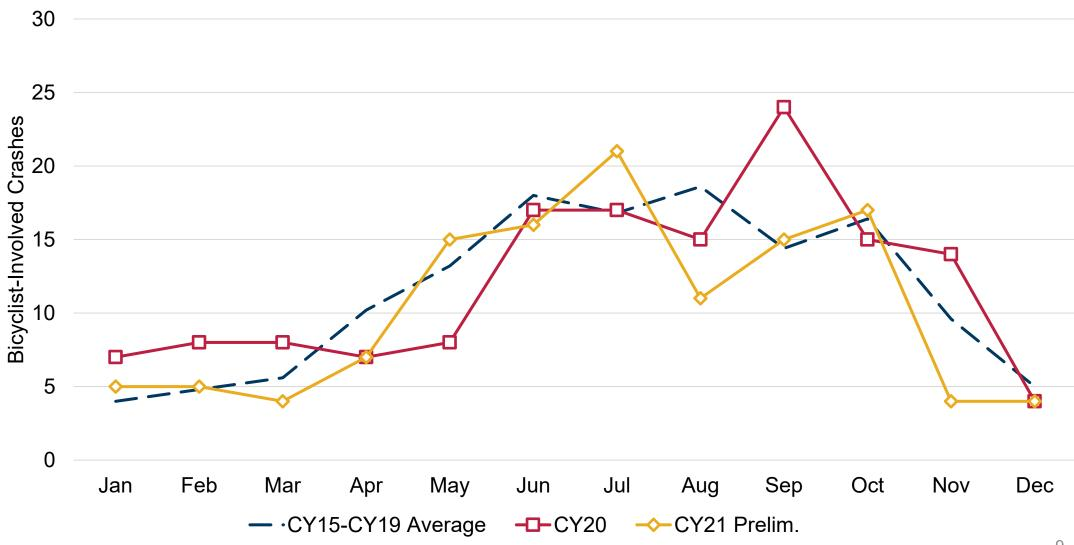
Motorist Only Collisions by Month



Pedestrian Collisions by Month

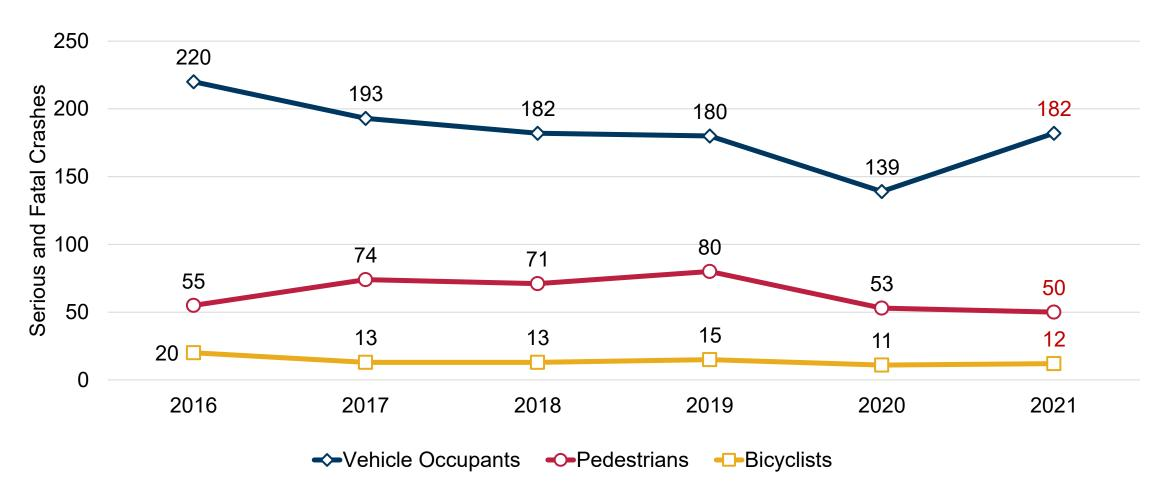


Bicyclist Collisions by Month



Serious and Fatal Crashes

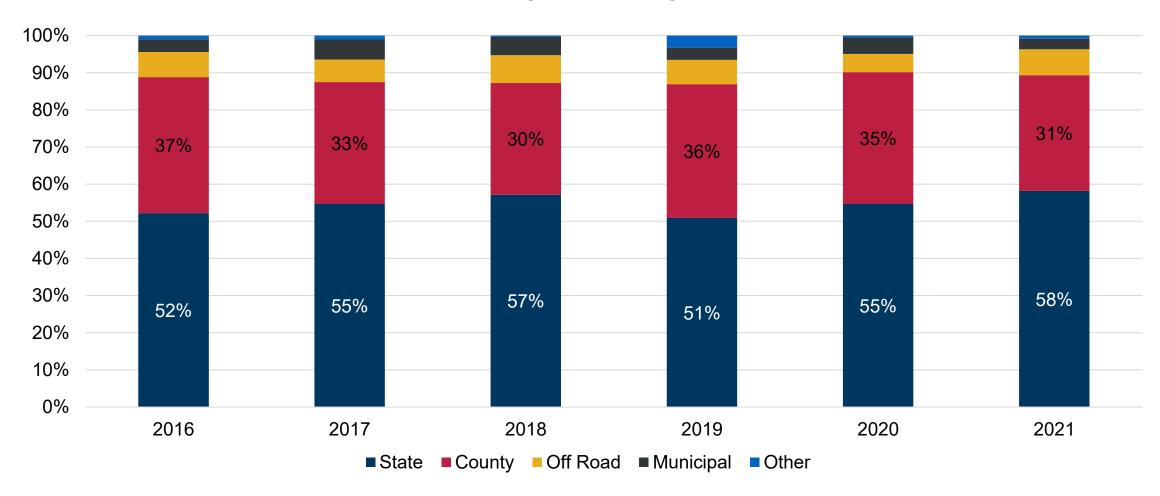
Comparing <u>January 1 - December 31</u> for each year



Source: MCPD. Includes MCPD, RPD, TPPD, GPD, and M-NCPPC MC reports. Data retrieved 01/24/22. Includes crashes where at least one party suffered serious or fatal injuries. 2021 data are preliminary.

Serious and Fatal Crashes

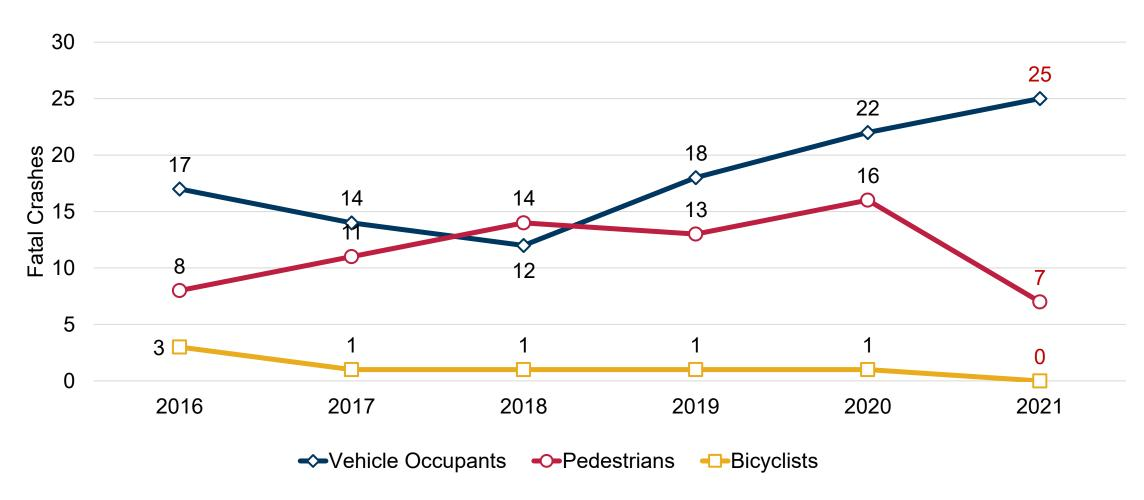
Crashes by Roadway Owner



Source: MCPD. Includes MCPD, RPD, TPPD, GPD, and M-NCPPC MC reports. Data retrieved 01/24/22. Includes crashes where at least one party suffered serious or fatal injuries. 2021 data are preliminary.

Fatal Crashes

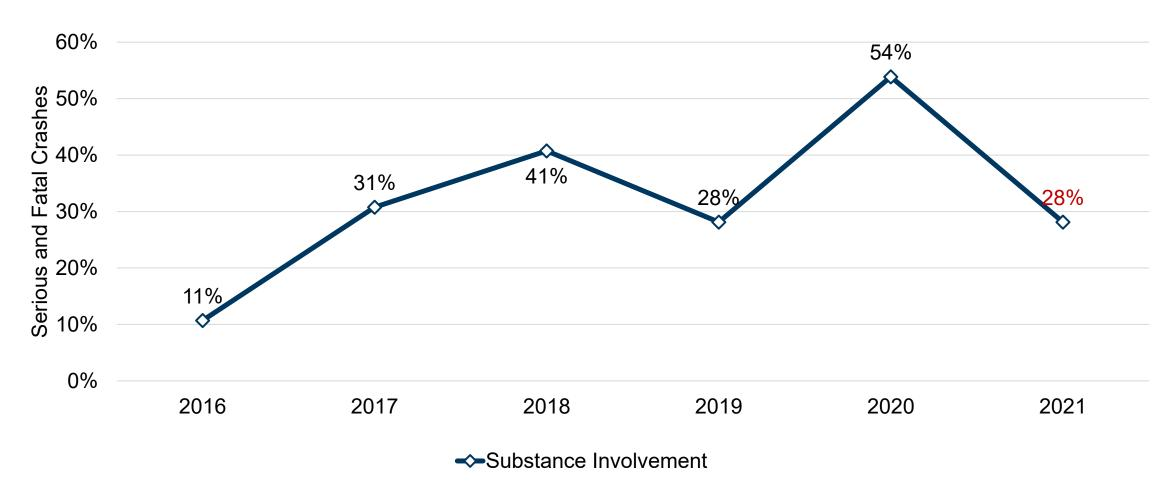
Comparing <u>January 1 - December 31</u> for each year



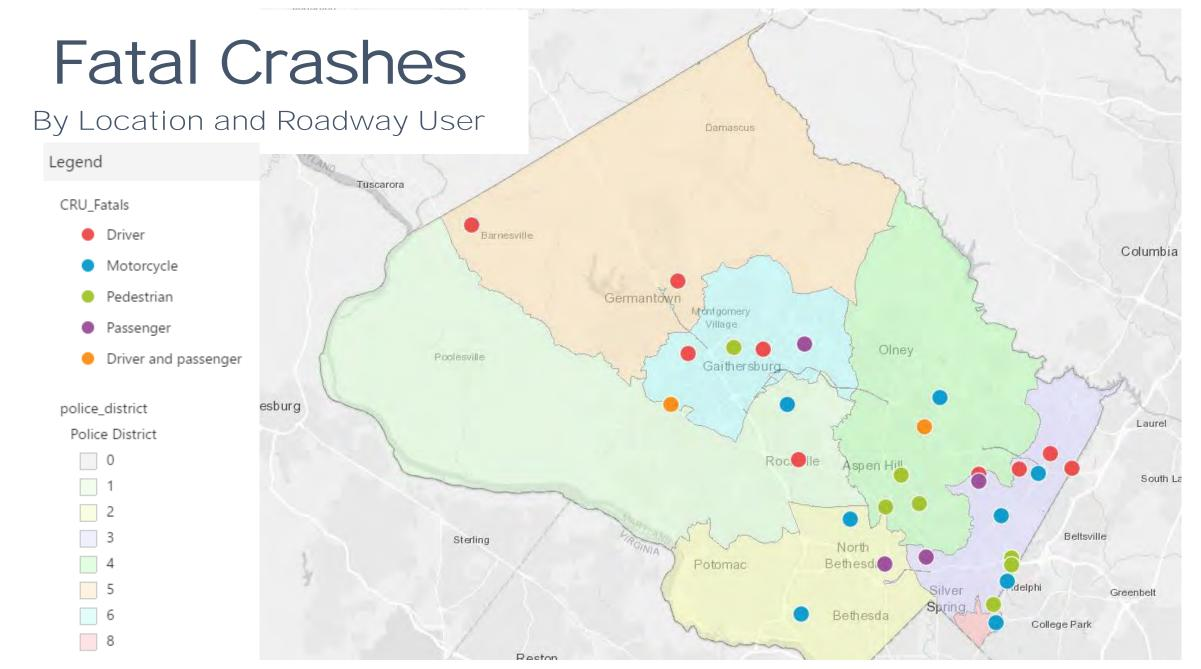
Source: MCPD CRU. Data retrieved 01/24/22. Includes crashes where at least one party suffered fatal injuries. 2021 data are preliminary.

Impaired Fatal Crashes

Percentage of fatal crashes with alcohol or drug use



Source: MCPD CRU. Data retrieved 01/24/22.



Source: MCPD CRU. Data retrieved 01/24/22. Includes crashes where at least one party suffered fatal injuries. 2021 data are preliminary.

Implementing Vision Zero

Project Highlights



ACTION PLAN & WORK PLAN

How the long-term and short-term plans relate



^{*}There are 66 total tasks under Safe Streets, but 3 are also listed under Safe Transportation, so removed from chart above to avoid double counting.

RECENT HIGHLIGHTS



New Beacons

Installed 3 Pedestrian Hybrid Beacons along Bel Pre Road.
Outreach to drivers and pedestrians at local shopping plazas and schools to raise awareness of new devices.

Installed PHBs at Spring St and First Ave and two along Fenton St in Silver Spring.



Holiday Task Force

Multi-agency enforcement and education initiative in November and December to curb impaired driving during the holidays.



Safe Walking Routes

Advancing Grove Street
Neighborhood Greenway Pilot
with installation of walking lane
and traffic calming devices.



Bikeway Construction

Planning Place
Bethesda Loop Projects
Emory Lane/ Muncaster Mill
Kensington Pkwy
White Flint West
Frederick Rd

CE Recommended FY23-28 CIP Budget

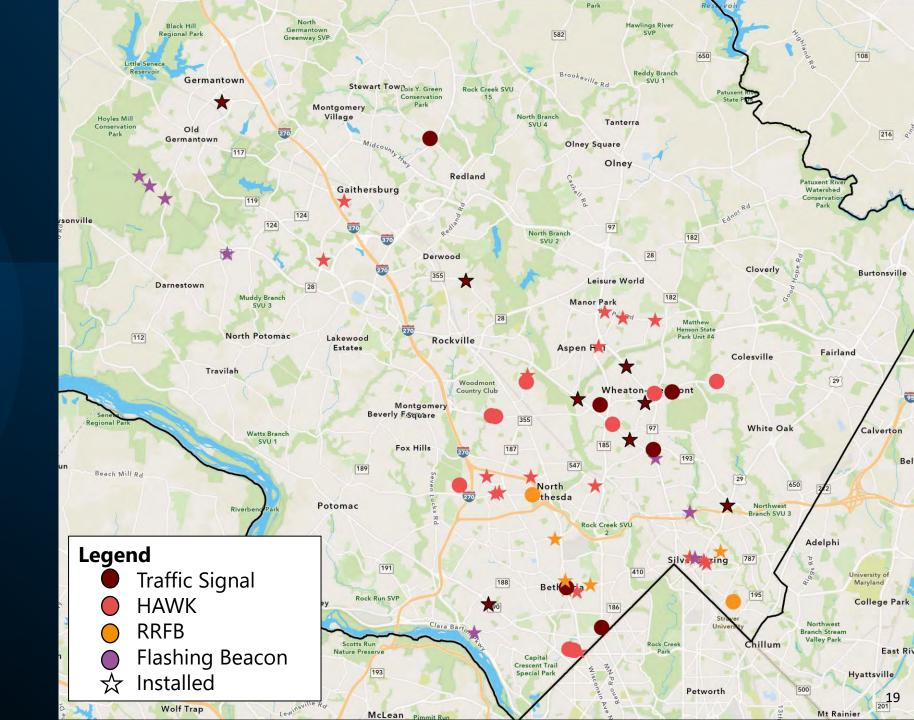
\$433.0 million to support Vision Zero implementation



- New Sandy Spring Bikeway project
 - New Tuckerman Lane Sidewalk project
- New US29 Pedestrian and Bicycle project to improve safe access to the FLASH transit stations
- Bicycle-Pedestrian Priority Improvements for Veirs Mill Road and the Wheaton Central Business District
- Increased funds for Safe Routes to School improvements and additional funds for sidewalk and curb replacement
- Community requested scope changes for Dale Drive
 Shared Use Path and Fenton Street Cycletrack projects
- More guardrails, traffic signals, traffic calming, street lighting, and improvements in bikeways, intersections, bus stops, and access to schools, parks, and trails.

Over 30 new installations since Vision Zero started

NEW SIGNAL AND BEACON INSTALLATIONS



Bikeway Projects Led by MCDOT

Currently Under Design or Construction

Design

- <u>Fenton Street</u> from Cameron Street to King Street
- Amherst Avenue from Arcola Avenue to Windham Lane
- Cheltenham Drive from Woodmont Avenue to Pearl St
- Metropolitan Branch Trail

Construction


- <u>Bethesda Avenue/Willow Lane (Capital Crescent Surface Trail Phase I)</u> from Woodmont Avenue to Wisconsin Avenue
- Woodmont Avenue Phase I from Montgomery Lane to Miller Avenue
- Montgomery Lane from Woodmont Avenue to Rockville Pike
- Marinelli Road from Rockville Pike to Nebel Street
- Grove St from Bonifant Street to Sligo Avenue
- Cameron Street to Planning Place
- Emory Lane and Muncaster Mill Road shared use path
- Frederick Road from Stringtown Road to Brink Road



Trail Crossing Improvements

Changes to trail crossings can include upgrading the crosswalks to high visibility, realigning crosswalks, sightline adjustments, improved signage, and new beacons.





Education and Outreach Events

Recent and Upcoming Events



Holiday Alcohol Task Force

Promoting Safe Rides Home

- Over 260 DUI arrests for sevenweek task force.
- 461 people utilized <u>SoberRide</u> in DC area.
- Outreach to bars and restaurants with free coasters with safety message.
- Launched new <u>Safe Ride Home</u> <u>page</u> to provide one stop shop for finding sober ride options in Montgomery County.



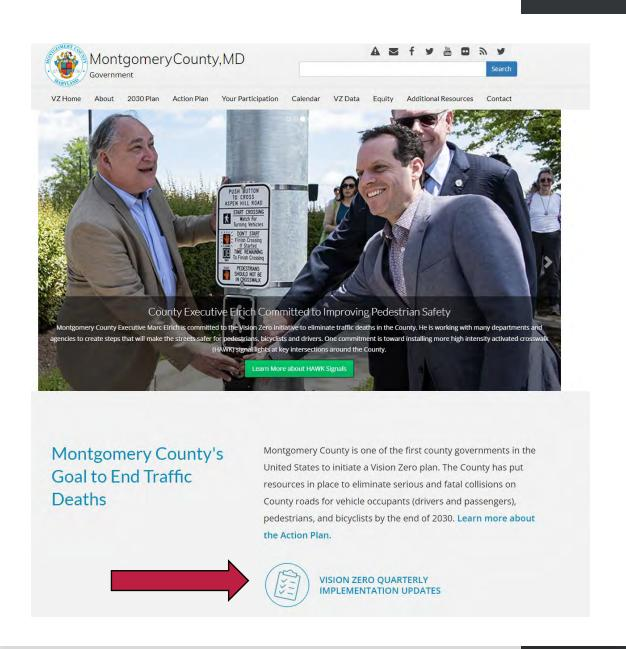


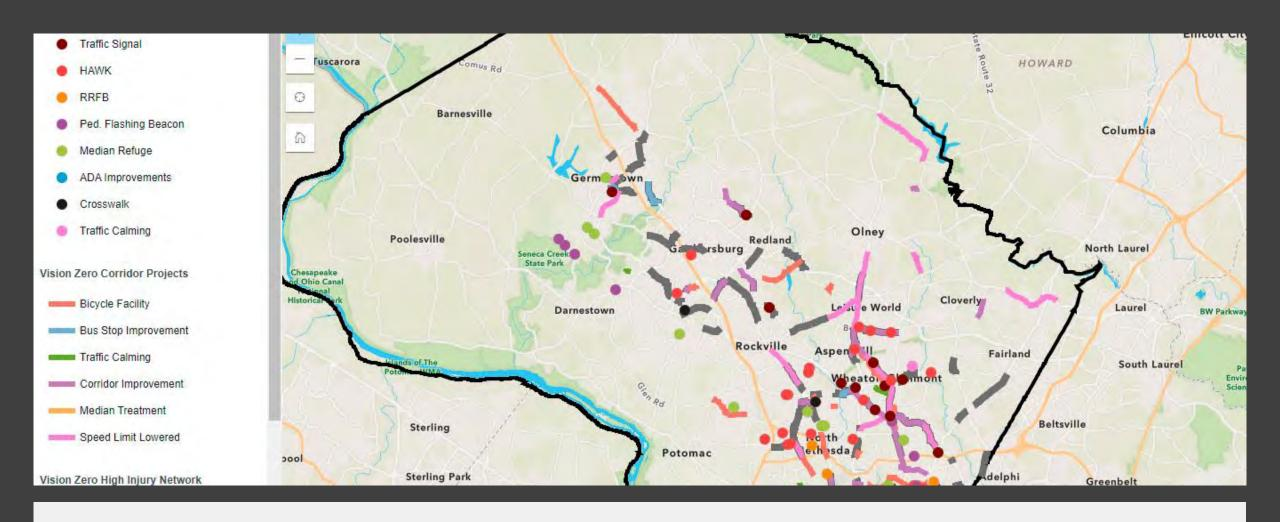


Heads Up/ Phones Down Video Contest

Contest runs from 2/1 - 2/22 for students.

Latest Updates on Vision Zero Website





Project Map

Find the latest details on projects in your neighborhood by checking out the <u>interactive</u> <u>project map</u>, visiting the <u>MCDOT project page</u>, or the <u>SHA project portal</u>.



QUESTIONS?