
Montgomery County Government Open Data Operations Manual

# FY 2019 ANNUAL UPDATE

Department of Technology Services Montgomery County Government, MD



Version History

VERSION	DATE	DESCRIPTION	AUTHOR
1.0	9/18/2014	Initial Release	Department of Technology Services,
			Montgomery County Government
2.0	7/15/2015	Annual Update	Department of Technology Services,
			Montgomery County Government
3.0	7/15/2016	Annual Update	Department of Technology Services,
			Montgomery County Government
3.5	4/07/2017	Modification to	Department of Technology Services,
		Section 10.5.2	Montgomery County Government
4.0	7/15/2017	Annual Update	Department of Technology Services,
			Montgomery County Government
5.0	7/15/2018	Annual Update	Department of Technology Services,
		-	Montgomery County Government

## **Table of Contents**

Table of Contents	3
dataMontgomery – Fiscal Year in Review	4
1.0 Introduction	5
1.1 About dataMontgomery	5
1.2 Scope	5
2.0 Policy Requirements	6
2.1 The Montgomery County Open Data Act	6
3.0 Dataset Inventory and Publishing Schedule	7
3.1 dataMontgomery Fiscal Year 2018 Achievements	7
3.1.1 Dataset Publication in Fiscal Year 2018	7
3.1.2 Open Data Initiative – Expanding Access to Data Using Voice Artificial Intelligence (AI)	8
3.1.3 Open Data Initiative –CountyStat Performance Dashboard Update	8
Interactive Self-Sufficiency Standard Tool	9
3.1.4 Open Data Initiative - Vision Zero	10
3.1.5 Open Data Initiative – Outreach	11
3.2 dataMontgomery Fiscal Year 2019 Plan	12
3.2.1 Dataset Publication in Fiscal Year 2019	12
3.2.2 Police Data Initiative – Year 4	
3.3 dataMontgomery Inventory for FY20 and Beyond	12
4.0 How did we establish our plan?	
4.1 Dataset Inventory Update Process	
4.2 Establishing the Publishing Priority for Datasets	
4.3 Revisions to Datasets and Priority Groupings	
4.4 Policy for Dataset Changes or Removal	
4.5 Data Privacy	
4.6 Open Data Project Governance and Staffing	
4.7 dataMontgomery Website Availability and Bandwidth	
Appendix A: Published Datasets	
Appendix B: Initial Dataset Inventory Process	
Appendix C: dataMontgomery Inventory for Fiscal Year 2019	
Appendix D: dataMontgomery Inventory for FY20 and Beyond	
Appendix E: Datasets Currently Unpublishable	
Appendix F: Dataset Count by Department and Prioritization	
Appendix G: openMontgomery Memorandum from CAO	
Appendix H: Dataset Scoring Methodology and Outreach	
Appendix I: MPIA Response Publishing	64

## dataMontgomery - Fiscal Year in Review

Over the past 12 months, Montgomery County's dataMontgomery team has made significant publishing progress and performed outreach to expand the use of data internally and in our communities. We have published data from every County department in our Executive Branch.

Highlights this past year include:

#### **Dataset Publishing:**

- Publishing 46 datasets, including crash incidents, adoptable pets, County open positions and master electrician licenses
- Conducting an annual, prioritized update of datasets available Countywide and compiling a publishing schedule for the upcoming fiscal year
- Maintaining previously published datasets and keeping them current by refreshing the data in accordance to the published data update frequency period

#### **Increasing Transparency Nationwide:**

- Partnering with our police department on the Police Data Initiative
  - Working with participating police departments nationwide to encourage the publishing of public police data in an open, consumable format and publicly support transparency with our community.
- Supporting open data practices nationwide:
  - Representing local government on a White House Roundtable on Leveraging Data as a Strategic Asset to help the Federal government build a data strategy.
  - Advised Federal U.S. Government Accountability Office (GAO) on best practices around the presentation of open data and the reporting and transparency of performance and financial data

#### **Encouraging the Use of Open Data:**

- Providing training opportunities to employees and exploring approaches of how open data can
  contribute to County work and assisting with identifying potential uses of open data to improve
  department operations while furthering our collective mission to serve our residents.
- Exploring the use of voice artificial intelligence (AI) and open data to better inform residents using home devices such as mobile apps, Alexa and Google Assistant.

In the upcoming year, we will continue work to publish public data using common language, update it in a timely manner and provide residents better access to government information to help them live and thrive in Montgomery County.

We want to thank our participating County departments for working so diligently to make public data available on dataMontgomery and the public for helping us better understand how we can help answer your questions using data.

## 1.0 Introduction

## 1.1 About dataMontgomery

A responsive and accountable County Government has long been among the County's highest priorities. On December 5, 2012, County Executive Isiah Leggett announced the "openMontgomery" initiative. This announcement was in concert with the Open Data Bill 23-12 introduced by Councilmember Hans Riemer. The full Council approved Bill 23-12 on December 4, 2012, and thereby enacted what is now the Montgomery County Open Data Act (see Montgomery County Code §§ 2-152 – 159), with an effective date of March 18, 2013. Together these actions launched the dataMontgomery website as the County's comprehensive single source of data supporting a path to even greater transparency, accessibility and efficiency in the future.

The dataMontgomery program seeks to provide residents and constituents with direct access to County datasets in consumable formats, so they may be viewed, sorted and used in various ways, including being potentially leveraged in the development of new applications and services by interested parties. Providing this information offers the public an opportunity to review and analyze raw data, and the opportunity to use it for a variety of purposes.

Link to the openMontgomery web portal: <a href="http://www.montgomerycountymd.gov/open/">http://www.montgomerycountymd.gov/open/</a>

Link to the dataMontgomery website: https://data.montgomerycountymd.gov/

Information about the project, including project staffing and governance, is included in Section 4.

### 1.2 Scope

Montgomery County has already made available many high value datasets though the dataMontgomery website (<a href="https://data.montgomerycountymd.gov/">https://data.montgomerycountymd.gov/</a>). The Montgomery County Government Open Data Operations Manual will document the additional County datasets that are not yet available on the dataMontgomery website, but which will be published in the future.

This Operations Manual has been prepared in compliance with the Open Data Act. The Operations Manual is intended to be a comprehensive inventory of the public datasets maintained by the Montgomery County Government as well as a commitment to make these datasets publicly available by the publication dates specified in this document.

This Operations Manual is available on Montgomery County's openMontgomery web portal (<a href="http://www.montgomerycountymd.gov/open/">http://www.montgomerycountymd.gov/open/</a>) and will be updated no later than July 15<sup>th</sup> on an annual basis.

For information on technical publishing standards, please refer to the Montgomery County Government Technical Standards Manual for Publishing a Public Dataset (<a href="http://www.montgomerycountymd.gov/DTS/Resources/Files/dataMontgomeryDataPublishingTechnicalStandards.pdf">http://www.montgomerycountymd.gov/DTS/Resources/Files/dataMontgomeryDataPublishingTechnicalStandards.pdf</a>).

## 2.0 Policy Requirements

## 2.1 The Montgomery County Open Data Act

The Montgomery County Open Data Act, codified in Sections 2-152 – 2-159 of the Montgomery County Code, sets a number of requirements for an Open Data Implementation Plan. As detailed in Montgomery County Code Section 2-158(a), the plan must:

- Include a summary description of a public dataset under the control of each agency on or after the bill took effect;
- Prioritize the public datasets for inclusion on the single web portal on or before December 31, 2018, under the standards adopted by the County; and
- Create a timeline for the inclusion on the single web portal.

If a public dataset cannot be made available on the single web portal on or before December 31, 2018, this Plan must state the reason why the dataset cannot be made available, and, to the extent practicable, the date by which the agency in possession of the public dataset believes that it will be available on the single web portal. See Montgomery County Code § 2-158(b).

Within 18 months after the Open Data Act took effect on March 13, 2013, the Chief Administrative Officer must issue to the Executive and Council, via Method (2) regulation, an Open Data Implementation Plan. See Montgomery County Code § 2-158(a). Subsequently, the Open Data Implementation Plan must be updated annually by July 15, 2015 and every July 15 thereafter until all public datasets to be published have been made available through a single web portal. See Montgomery County Code § 2-158(c).

Additionally, the Open Data Act also has a provision that covers Public Information Act Responses. See Montgomery County Code § 2-159. The provision requires this Open Data Implementation Plan to document which data elements are to be made available on the web portal for each Maryland Public Information Act request and a schedule for implementation.

In accordance with the Open Data Act, the Open Data Implementation Plan specifies:

- "The list of public datasets will be described and maintained in the Operations Manual." See COMCOR 2.152.01.04(b).
- "A dataset publication timeline will be published in the Operations Manual, based on Budgeted resources." See COMCOR 2.152.01.04(d).
- "The Director will publish and maintain policy and process details for MPIA Publishing in the Operations Manual." See COMCOR 2.152.01.08(c).
- "On July 15, 2015, and every July 15 thereafter, the Director will publish an update to the Open Data Operations Manual on the Open Data web portal." See COMCOR 2.152.01.09(a).

## 3.0 Dataset Inventory and Publishing Schedule

## 3.1 dataMontgomery Fiscal Year 2018 Achievements

In addition to the datasets previously published since our dataMontgomery site launched, in Fiscal Year 2018 (FY18, July 1, 2017 – June 30, 2018), our team published and maintained numerous datasets, explored internal uses of open data and performed outreach activities.

The sections below will detail the datasets published on the dataMontgomery website and several additional Open Data Initiatives completed in FY18.

#### 3.1.1 Dataset Publication in Fiscal Year 2018

The FY18 work plan for the dataMontgomery team resulted in the publishing of forty-six datasets. These datasets have a high priority rankings, plus additional datasets for which preparations had been started, and some datasets that are associated with the highest priority datasets scheduled to be published. Datasets that have been deemed unpublishable or duplicate are listed in *Appendix E: Datasets Currently Unpublishable*.

Please refer to Sections 4.1 to 4.4 of this document for more information on the dataset inventory process and the prioritization of datasets, including priority grouping.

The number of datasets scheduled to be published in FY18 was derived from the estimated relative complexity (effort to publish) for each dataset, balanced with other dataMontgomery initiatives and the allotted resources for dataMontgomery efforts.

#### Highlights Include:

- Crash Incidents
- Bias Incidents (Hate Crimes)
- Active Road Closures
- Pool Inspections
- Adoptable Pets

The complete list of datasets published is detailed in Appendix A and provided in a searchable, consumable format. (Link https://data.montgomerycountymd.gov/Government/Published-Datasets/ytrk-7s8p)

Figure: Adoptable Pets:

Pet name :	Animai	Pet Age :	Pet Size	Color :	Breed :	Sex :
DRE	DOG	8 MONTHS	MED	BRINDLE	BOXER / GERM SHEPHERD	М
KAY	BIRD	3 YEARS	SMALL	BLUE / WHITE	PARAKEET	F
*TEDDY	CAT	3 MONTHS	KITTE	BLACK / WHITE	DOMESTIC SH	N
LIAM	BIRD	15 YEARS	SMALL	GRAY / YELLOW	COCKATIEL	М
MAX	BIRD	30 YEARS	SMALL	WHITE	COCKATOO	М
DOLLY	CAT	11 YEARS	SMALL	CALICO	DOMESTIC SH	S
ANNA	DOG	9 MONTHS	PUPPY	BLACK / WHITE	POINTER / BASENJI	S
SAMMI	CAT	4 YEARS	MED	BLUE	RUSSIAN BLUE	N
*KITTY G	CAT	8 YEARS	LARGE	BLUE	BRITISH SH	N
ALI TURTLE	OTHER	25 YEARS	X-LRG	BROWN	TURTLE / REDEARED SLIDER	F

## 3.1.2 Open Data Initiative – Expanding Access to Data Using Voice Artificial Intelligence (AI)

When will my leaves get collected? How can I do business with Montgomery County? Which shelter should I go to?

Imagine bypassing government websites and instead automatically obtaining current government information specific to your needs.

Montgomery County is exploring uses of AI to provide specific information about resident questions and county service schedules based on the resident's address. Using tools like Alexa and Google Assistant, open data and existing geocoding services, we have been working on prototypes that allow a resident to ask questions and receive a custom response based on their address. Our goal is to create a Montgomery County skill that can better inform residents and help them live and thrive in Montgomery County. We will conclude our study of this concept in FY19.



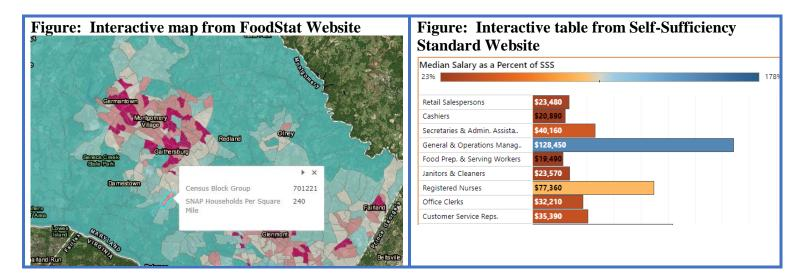
## 3.1.3 Open Data Initiative – CountyStat Performance Dashboard Update

CountyStat is the performance management and data analytics team within the Office of the County Executive of Montgomery County, Maryland. Established in 2007 and serving under the Chief Administrative Officer (CAO), CountyStat uses data strategically to monitor, assess, and improve the effectiveness, efficiency, and performance of County services, solve problems, and develop targeted action plans and strategies to deliver results for our residents, businesses, and communities. CountyStat requires decisions, actions, and policies that are driven by the extensive use of data, quantitative and qualitative analysis, and outcome-focused performance management.

As Montgomery County moves more data online using the dataMontgomery website, it is important to support to the extent possible the County's performance metrics using this published data rather than quarterly or annual summaries. In May 2015 CountyStat replaced the original performance dashboard with a more engaging and interactive representation, built on a platform related to dataMontgomery. Socrata's "Open Performance" platform allows site visitors to view performance measures either by priority objective or by department. Every dataset that supports each measure, as well as the higher-level indicators that speak to the County's performance in quality of life areas (housing burden, commuting practices, graduation rates, etc.) and benchmark the County against our national and regional peers, is downloadable exactly like an open dataset on dataMontgomery, allowing the public to further explore and analyze the underlying data. Some measures that are rooted in existing dataMontgomery datasets have live connections built in that automatically update on the same refresh schedule as dataMontgomery. Additionally, the new site displays Cross-Departmental Initiatives such as Positive Youth Development in a manner that highlights and encourages collaboration between the various stakeholders.

In all, the CountyStat site makes "live" several hundred new datasets, adding them to the growing list available on dataMontgomery. In FY19 CountyStat will be adding FY18 actual performance data and projected numbers through FY21 to the site, and updating the associated performance improvement plans with departments'

input, as well as continuing to build out additional pages for more Cross-Departmental Initiatives such as Vision Zero, plus enhanced Community Dashboards which offer data on the County's population and related demographic factors (age, ethnicity, languages spoken, etc.). In FY18 CountyStat used Census and County-related public and administrative data to build several new and interactive applications that support County initiatives such the Food Security Strategy ("FoodStat") and a Self Sufficiency Standard tool that can be used County departments as well as community partners such as nonprofits and others that allow users to explore relevant data that can inform and drive progress on these issues. CountyStat also continues to discover new ways to leverage this data, such as sharing the FoodStat application with the Office of Emergency Management and Homeland Security plus the regularly convened cross-agency Emergency Management Group to highlight the data around vulnerable populations that would be the most likely recipients of County services in a natural disaster or other crisis situation.




#### Link Reference:

Website	URL
CountyStat	https://reports.data.montgomerycountymd.gov/countystat
FoodStat	https://bit.ly/2xQ5BmJ
Interactive Self-Sufficiency Standard Tool	https://tabsoft.co/2nwYZSN

## 3.1.4 Open Data Initiative - Vision Zero

In FY18, the County began implementation of the Vision Zero Two-Year Action Plan. The Action Plan guides how the County will eliminate severe and fatal crashes from our roadways by 2030. The County will expand awareness of Vision Zero through outreach events, a dedicated website, and launching a roadway safety concerns feedback map. Ongoing analysis and engineering projects will be supported by various open data sources available on dataMontgomery and the State of Maryland's open data portal to include collision data, centerline data, and annual average daily traffic data.



#### Link Reference:

Website	URL
Vision Zero	http://www.montgomerycountymd.gov/visionzero/
Vision Zero Action Plan	http://www.montgomerycountymd.gov/visionzero/action.html

#### 3.1.5 Open Data Initiative - Outreach

We continued our efforts to help residents gain awareness of available dataMontgomery resources and assist government peers with open data best practices, including:

#### **Engaging Our Community:**

- Promoting awareness of the dataMontgomery site
- Assisting data-owning Departments with the outreach and rollout for identified datasets
- Continued use of a dataMontgomery Twitter account (@dataMontgomery) to communicate when datasets have been published and other open data noteworthy events

#### **Collaborating with Peer Governments**

• Speaking at local, regional, and national conferences about Montgomery County's open data best practices and experiences

#### **Participating in Nationwide Data Initiatives**

#### National/Federal Open Data

Montgomery County continues to support and encourage other governments to adopt open data practices to make public data freely available and has assisted with federal efforts such as:

- Representing local government on a White House Roundtable on Leveraging Data as a Strategic Asset to help the Federal government build a data strategy.
- Advised Federal U.S. Government Accountability Office (GAO) on best practices around the presentation of open data and the reporting and transparency of performance and financial data

#### Police Data Initiative

As one of the original participants in the White House Open Data Policing Data initiative, the original intention was to set an example to increase transparency in policing activities and further engage with the community, participating organizations commit to publishing high value, consumable policing data and working together to set a benchmark for policing data nationwide. In 2017, this effort was renamed the Police Data Initiative (PDI) and is coordinated by the Police Foundation groups. To date, there are now over 130 participating police organizations.

dataMontgomery has been a proud partner with MCPD on the Police Data Initiative to publish public police data in an open, consumable format and publicly support transparency with our community. Montgomery County met the goals we committed to, including the publishing of traffic violations, crime incidents, assaults on officers, daily arrests, and internal affairs allegations. This year, we added <a href="mailto:bias">bias</a> incidents (hate crimes), <a href="mailto:crash incidents">crash incidents</a>, <a href="mailto:crash reporting">crash incidents</a>, <a href="mailto:crash reporting">crash reporting</a> (drivers) and <a href="mailto:crash reporting">crash reporting</a> (non-motorists) datasets to this list.

### 3.2 dataMontgomery Fiscal Year 2019 Plan

The focus for Fiscal Year 2019 is to continue publishing and maintaining datasets from our countywide dataset inventory in an understandable, informational format.

#### 3.2.1 Dataset Publication in Fiscal Year 2019

Datasets were identified from the highest priority group, additional datasets for which preparations had been started, and some datasets that are associated with the highest priority datasets scheduled to be published.

Highlights Will Include:

- Food Assistance Providers
- Residential Rental Licensing
- Bid Tabulations
- Illegal Dumping
- Energy Benchmarking

The list of datasets in the FY19 plan is detailed in Appendix C and provided in a searchable, consumable format. <a href="https://data.montgomerycountymd.gov/Government/FY19-Datasets-ODOM-Appendix-C/3ggs-ekti/data">https://data.montgomerycountymd.gov/Government/FY19-Datasets-ODOM-Appendix-C/3ggs-ekti/data</a>

#### 3.2.2 Police Data Initiative - Year 4

In 2015, Montgomery County was invited to participate in the Police Data initiative. The goal over these past years has been to increase transparency in policing activities and further engage with the community, participating organizations have been asked to commit to publishing high value, consumable policing data and work together to set a benchmark for policing data nationwide.

dataMontgomery will continue the ongoing partnership with our police department to participate in this effort to use data to communicate and engage with our community publishing more data, including 911 Computer-Aided Dispatch (CAD) Calls.

## 3.3 dataMontgomery Inventory for FY20 and Beyond

The prior sections of this document detailed the datasets already available on the dataMontgomery website and the datasets scheduled for publication in the coming fiscal year. The remaining datasets identified in the dataset inventory process are detailed in the table below. These datasets are scheduled for publication in Fiscal Year 2020 or later, based on their priority rankings.

Datasets in the lowest priority categories will be evaluated to ensure resources expended to publish the dataset are justified before they are scheduled for publication. It is expected that not all datasets will be published.

The table is sorted by Department, then by priority (highest to lowest). The complete inventory of datasets is published as a dataset on the dataMontgomery website. (Link: <a href="https://data.montgomerycountymd.gov/Government/ODOM-Appendix-D-dataMontgomery-Inventory-for-FY20/3jag-en2c/data">https://data.montgomerycountymd.gov/Government/ODOM-Appendix-D-dataMontgomery-Inventory-for-FY20/3jag-en2c/data</a>)

## 4.0 How did we establish our plan?

The inventory, scheduling and publishing of datasets that have resulted in the plan described in 3.0 Dataset Inventory and Publishing Schedule is the result of a great deal of process, structure and activities. This section describes the foundational activities that have occurred to develop this plan and effectively run our open data program.

### 4.1 Dataset Inventory Update Process

Montgomery County has 31 Executive Branch departments, offices and agencies, which collectively employ more than 600 applications, databases, and spreadsheets from which "data" may be derived. In 2014, in collaboration with executive branch departments and offices, an extensive inventory effort was completed that resulted in a comprehensive dataset inventory of approximately 575 datasets. Please see Appendix B – Initial Dataset Inventory Process for Dataset Inventory for more information on how the foundational dataset inventory was compiled.

In order to comply with the Open Data Act's requirement for annual update of Montgomery County's dataset inventory, Montgomery County needed to develop a systematic approach to 1) identify, inventory and prioritize newly identified datasets; 2) incorporate the new datasets in the overall dataset inventory and publishing schedule.

To facilitate the annual dataset inventory update, DTS created an online intake form for departments to submit the new dataset candidates and request the removal of datasets currently included in the dataset inventory list. Each new dataset was scored and prioritized using the existing scoring criteria (See 4.2 Establishing the Publishing Priority for Datasets for information on publishing priority). At the same time as this internal view of data inventory was occurring, Montgomery County also looked externally to our residents. Public users have the opportunity to either request new data or changes to existing datasets using the dataMontgomery "Suggest a Dataset" form. This feedback is captured on an ongoing basis and communicated to the data owning Departments. Each participating office and department inventory process was finalized with formal certification authorized by the department or office Director.

In Fiscal Year 2018, as a result of this exercise, 16 new datasets have been added to the dataset inventory and 60 existing datasets have been determined to be currently unpublishable or duplicate. The reasons for being unpublishable are described in Appendix E: Datasets Currently Unpublishable.

## 4.2 Establishing the Publishing Priority for Datasets

Once all the dataset candidates were collected, the datasets were subjected to a quantitative prioritization process, which was also used during the initial dataset inventory exercise in 2014. The goal of the prioritization process was to assign each dataset a "score" representing their value relative to each other. Every dataset's value was independently rated on twelve criteria, six "internal" and six "external," by CountyStat and the Public Information Officer. For additional information on the scoring values for prioritizing the datasets, including the scoring methodology used, please refer to Appendix H of this document.

The result is a list that ranks the datasets in a manner that allows us to manage the inventory pipeline and get the highest value datasets published first. After scoring and ranking the datasets, Montgomery County feels that this approach was effective in creating a well-balanced pipeline that reflects the priorities of the government and the community.

Please note that there are number of factors that affect the priority ranking of a dataset. While the value to residents is certainly a very significant factor when forming the priority ranking of a dataset, there are other internal factors which also affect the ranking. For example, datasets that improve the internal efficiency and communication within the government may rank higher.

Each dataset has been assigned a numerical score ranging from 0 to 100. Based on this numerical score, the County has established the following 5 priority groupings:

- Group P1: Datasets ranked 80 and above
- Group P2: Datasets ranked 70 79
- Group P3: Datasets ranked 60 69
- Group P4: Datasets ranked 50 59
- Group P5: Datasets ranked 49 or lower

The priority groups will be used as a guideline in scheduling datasets for publication. Generally, the datasets with higher rankings will be scheduled for publication before datasets with lower rankings. However, there are certain factors which may lead to slight deviations in scheduling by priority groups. For example, if a highly ranked dataset resides on a source system scheduled for imminent replacement, publication of that dataset would likely be delayed until the new system comes online to avoid "rework" in developing interfaces for publication. In another example, if in the process of publishing of a highly ranked dataset it is discovered that the required interfaces could also be easily leveraged to publish a companion lower ranked dataset, then the decision will like be made to publish both datasets at the same time for efficiency.

## 4.3 Revisions to Datasets and Priority Groupings

The list of datasets scheduled for publication on dataMontgomery is not a static list. As new IT systems come online, the data contained in these systems will be inventoried and prioritized for publication on dataMontgomery.

The priority rankings for a dataset may also change over time. A dataset with a certain priority ranking today may be reprioritized with a new priority ranking based on changes to any of the internal or external factors, such as:

- A department may define a new headline measure that includes the dataset
- A department identifies cost savings or improved efficiency gained from publication of the dataset
- A dataset used by only one department becomes valuable to multiple departments
- Citizens identify that publication of the dataset will make a positive impact on the community
- Citizens or local businesses identify the dataset a creating an economic opportunity

Montgomery County will continue to solicit input from our citizens in a variety of ways, including:

- Public outreach events such as Town Halls, focus groups, etc.
- Online feedback, including online surveys and engageMontgomery (link: <a href="http://montgomerycountymd.gov/open/engage.html">http://montgomerycountymd.gov/open/engage.html</a>)
- Feedback solicited from the dataMontgomery website. At the bottom of the main page, users are asked to "Suggest a Dataset" if they did not find they are looking for. These requests are sent directly to the dataMontgomery project team.

## 4.4 Policy for Dataset Changes or Removal

Each dataset published on dataMontgomery must be reviewed and authorized by the department owning the data prior to publication via a signed Dataset Publication Agreement. Datasets with data impacting multiple departments must also be authorized by the County's Open Data Workgroup. As part of this agreement, the department agrees to update and maintain the source data keep it as accurate and useful as possible.

For any structural changes required for a published dataset (adding or deleting data elements), the owning department must complete a formal Change Order which modifies the original Dataset Publication Agreement.

This Change Order requires the same signature level authority as the original agreement to publish the dataset.

If a department can no longer maintain a published dataset, the department must complete a formal Change Order to remove the dataset from dataMontgomery or indicate this during the annual certification of a department's dataset inventory, which requires department Director signature authority. These requests will be reviewed and approved by the dataMontgomery Steering Committee.

The goal of any successful open data program is to provide limitless access to all published data. However, circumstances may dictate that a dataset should be removed from dataMontgomery, such as data is found to be inaccurate or loses applicability/usability over time. Any decision to remove a dataset from dataMontgomery will not be taken lightly. However, the County maintains the Right to Discontinue, as detailed in the Terms of Use, Section 6.

The datasets removed or postponed have been listed in Appendix E: Datasets Currently Unpublishable.

## 4.5 Data Privacy

In the interest of government transparency and accountability, Montgomery County's open data program establishes the goal of publishing as much government data as can be published. But what criterion are used to determine if a dataset is publishable and what safeguards are in place to ensure that inappropriate information is not published?

First and foremost, any data that is protected by any personal privacy legislation (HIPAA, MPIA etc.) will not be published on dataMontgomery. Additionally, any data collected by Montgomery County where publication of the data might pose a public safety threat will not be published on dataMontgomery. Please refer to Sections 7 & 8 of Appendix I: MPIA Response Publishing, contained in this document, for a detailed listing of the types of information that must not be made public.

The dataMontgomery team has implemented many safeguards designed to ensure that this type of protected information is not published on the dataMontgomery website, including:

- 1. Every dataset containing data that has not been previously published on some other platform must be reviewed by the Office of the County Attorney staff assigned to support dataMontgomery. The legality of publishing the data in each dataset is part of this review.
- 2. The dataMontgomery Steering Committee includes a member of the Office of the County Attorney staff.
- 3. The dataMontgomery Workgroup includes a member of the Police Department staff.
- 4. Prior to publication, every new dataset must first be released onto a private development area of dataMontgomery, where is must be reviewed and approved in writing by the Director of the department owning the data, certifying that the dataset is ready for publication.

## 4.6 Open Data Project Governance and Staffing

Montgomery County's Department of Technology Services (DTS) has established a multi-layered governance process for the Open Data project. The governance process used for this project leverages the governance processes as defined in the County's Enterprise Technology IT Strategic Plan, Section 6: Governance, which can be viewed on-line on the Montgomery County Government website under the Department of Technology – Strategic Plan (<a href="http://www.montgomerycountymd.gov/dts/resources/files/ETSP6.pdf">http://www.montgomerycountymd.gov/dts/resources/files/ETSP6.pdf</a>).

The Open Data Steering Committee is chaired by an Assistant Chief Administrative Officer and consists of the Director of the Department of Technology Services, the Director of the Public Information Office; the CountyStat Manager; and a liaison from the Office of the County Attorney. Generally, the Steering Committee meets to review overall policy objectives and issues related to the County's Open Data program.

The Open Data Workgroup is chaired by the DTS's Open Data Project Manager and consists of representatives from the Department of Technology Services, the Public Information Office, the Montgomery County Police Department, the Public Information Office and CountyStat. Generally, the Workgroup meets as needed to review tactical issues with the County's Open Data program, including dataset identification, prioritization and publication.

DTS has formed a matrixed Open Data Project Team tasked with overseeing the execution of the Open Data Implementation Plan. The DTS team consists of an Open Data Project Manager, project management staff from DTS Project Management Office and technical staff from the DTS Enterprise Service Bus Team. The Project Manager and project management staff generally work with the County's Departments and Agencies to identify and prepare datasets for publication. The technical staff works with Departments to develop the programs to automate, wherever possible, the publication of the Departmental datasets onto dataMontgomery. The Open Data Project Team is staffed at a level to support the publication of new datasets and development of new Open Data Initiatives, as detailed in Section 4 of this document, as well as the ongoing operations of the dataMontgomery website.

Additionally, each County department has a Point of Contact (POC) who represents their department in the process of identifying, documenting and eventually publishing the data from their department. All of the POCs have access to training and education on open data topics and have become the leaders in their departments for this open data initiative. Please refer to the next section of this document for more information on the data inventory process and the POC's vital role in support of this effort.

### 4.7 dataMontgomery Website Availability and Bandwidth

The County has selected a leading cloud provider to host our single-source open data portal as a cloud service. The vendor is responsible for maintaining 24 x 7 website availability, with minimal scheduled interruptions for internal maintenance. The vendor also is required to provide sufficient bandwidth robust response times to dataMontgomery users.

## Appendix A: Published Datasets

Through the end of Fiscal Year 2018 (FY18), Montgomery County Government published 241 datasets, representing County Departments, on the dataMontgomery website (<a href="https://data.montgomerycountymd.gov/">https://data.montgomerycountymd.gov/</a>).

The County's Fiscal Year runs from July 1 – June 30. The table below lists all published datasets.

This data is also available in a searchable and consumable format:

(Link: https://data.montgomerycountymd.gov/Government/Published-Datasets/ytrk-7s8p)

Department	Dataset Name	Description
Board of Elections	2014 Early Voting Centers Map	Map of 2014 early voting locations in Montgomery County as selected October 21, 2013, subject to approval by the Maryland State Board of Elections. For more information, see www.777vote.org.
Environmental Protection	Reported Sanitary Sewer Overflows	Sanitary sewer overflows reported to the Department of Environmental Protection by the Washington Suburban Sanitary Commission or individuals in the County.
Finance	Real Property Tax Rates	Real property tax rate for 2012
Finance	Spending Disclosure – Fiscal Year 2011	The purpose of this Spending Disclosure dataset is to allow the public to search and view summary information on payments made to recipients (referred to as suppliers) that received \$25,000 or more in a fiscal year.
Finance	Spending Disclosure – Fiscal Year 2012	The purpose of this Spending Disclosure dataset is to allow the public to search and view summary information on payments made to recipients (referred to as suppliers) that received \$25,000 or more in a fiscal year.
Finance	Spending Disclosure – Fiscal Year 2013	The purpose of this Spending Disclosure dataset is to allow the public to search and view summary information on payments made to recipients (referred to as suppliers) that received \$25,000 or more in a fiscal year.
Finance	Spending Disclosure – Fiscal Year 2014	The purpose of this Spending Disclosure dataset is to allow the public to search and view summary information on payments made to recipients (referred to as suppliers) that received \$25,000 or more in a fiscal year.
General Services	CIP Status	Capital Improvement Project listing
Health & Human Services	Food Inspection	This dataset includes food inspection results for non- mobile food establishments in Montgomery County that have an active license.
Human Resources	Employee Salaries	Salary information for all active, permanent employees of Montgomery County, MD. This data updated annually.
Human Resources	Tuition Assistance	This dataset includes a list of classes approved and paid through the County tuition assistance program, including the title and description of the course, the school the course will be taken at, the degree this class curriculum is a part of, the Department and title of the requestor, the dollar amount reimbursed to the employee.
Intergovernme ntal Relations	Bills Tracked by OIR	General Assembly bills followed by OIR
Liquor Control	Alcoholic beverage license violations	Detail of license violations issued.

Management & Budget   (Operating and Capital)   Management	
Management & Budget   Approved Budget- Internal Service Funds   Fiscal Year 2013   Approved Dudget- Internal Service Funds   Contracts	
Approved Budget- Internal Service Funds (ISF) are proprietary funds u (primarily goods and services) prov department to other departments of government on a cost-reimbursable Tiscal Year 2013  Budget Budget approved operating budget for Mon Management Fiscal Year 2014  Budget Budget Budget approved operating budget for Mon Management Fiscal Year 2014  Budget Budget Budget approved operating budget for Mon Management Budget Budget Approved Departing budget for Mon Management County Executive Recommended Operating Budget Departing Budget Departing Budget Departing Budget Internal Service Funds  Management Recommended Operating Budget Internal Service Funds  Management Recommended Operating Budget Internal Service Funds  Management Service Funds  Management FY13 Budget - Internal Service Funds  Management Recommended Budget (Capital + Operating) Budget Data for both PSP and CIP Executive Recommended Operating Budget Approved Operating Budget Demolition Permits Data for all Demolition Permit applic Services Permits  Management Permitting Demolition Permits Data for all Demolition Permit applic services Permits Data for all Mechanical Permit applic services Permits Data for all Mechanical Permit applic services Permits Commercial Permits Data for all Mechanical Permit applic services Permits Commercial Permits Data for all Demolition Permit applic services Permits Commercial Permits Data for all Demolition Permit applic services Permiting Commercial Permits Data for all Demolition Permit applic services Permits Commercial Permits Data for all Commercial Building Permitting Commercial Permits Data for all Commercial Building Permital Permital Services Permits Data for all Commercial Building Permital Permita	get data included in the
Internal Service Funds  Management & Budget Budget Budget Budget Budget Budget Internal Service Funds  Management & Budget Budget Budget Internal Service Funds  Management & Budget Budget Internal Service Funds  Management & Budget Budget Internal Service Funds  Management & Budget Budget Budget Internal Service Funds  Management & Budget Budg	•
Management	
Management & Budget Budget Budget Approved Budget-Internal Service Funds Budget Recommended Operating Budget Albudget Pinternal Service Funds Budget Recommended Operating Budget Albudget Pinternal Service Funds Budget Recommended Operating Budget Pinternal Service Funds Budget Recommended Operating Budget Pinternal Service Funds Budget Recommended Operating Budget Pinternal Service Funds Pry13 Budget Pinternal Service Funds Pry14 Budget Internal Service Funds Pry14 Budget Pry15 Budget Pry16 Budget P	
Management & Budget Budget Budget Approved Budget Internal Service Funds Budget Budget Abudget Accommended Operating Budget Abudget Budget Budget Abudget Budget Budget Internal Service Funds Abudget Budget	
Management & Budget         Fiscal Year 2013 Budget         This dataset includes the Fiscal Year approved operating budget for Mon This dataset includes the Internal Service Funds           Management & Budget         Approved Budget-Internal Service Funds         Included in the annual operating budget for Mon This dataset includes the Fiscal Year approved operating budget for Mon This dataset includes the Fiscal Year approved operating budget for Mon This dataset includes the Fiscal Year approved operating budget for Mon Montgoment County Executive Recommended Operating Budget Montgomery County.         This dataset includes the Fiscal Year approved operating budget for Fy2to Executive Recommended Operating Budget — Internal Service Funds           Management & Budget         Recommended Operating Budget — Internal Service Funds         This dataset includes the Internal Service Fund Internal Service Funds included in the annual operating budget operating budget operating budget Internal Service Funds           Management & Budget         Recommended Budget (Capital + Operating)         This dataset includes the Internal Service Funds included in the annual operating budget Data for both PSP and CIP Executive Recommended operating Budget Data for both PSP and CIP Executive Recommended Operating Budget Data for all Electrical Permit application Permiting Budget Data for all Electrical Permit application Permiting Demolition Permits Data for all Permition Permit application Permiting Permi	
& Budget         Budget         approved operating budget for Mon           Management         Fiscal Year 2014         This dataset includes the Internal S included in the annual operating budget letternal Service Funds           Management         Budget         This dataset includes the Fiscal Year approved operating budget for Mon           Management         Budget         This dataset includes the Fiscal Year approved operating budget for Mon           Management         Recommended Operating Budget         Montgomery County.           Management         Recommended Operating Budget – Internal Service Funds         Montgomery County.           Management         FY13 Budget – Internal Service Funds included in the annual operating budget operating budget included in the annual operating budget included in the annual operating budget operating budget operating budget included in the annual operating budget included in the annual operating budget ope	
Management & Budget	ar* 2013 Council-
& Budget         Approved Budget-Internal Service Funds         included in the annual operating budget           Management & Budget         Fiscal Year 2014         This dataset includes the Fiscal Year approved operating budget for Mon approved operating budget for Mon approved operating budget for Mon approved operating Budget for Montgomery County.           Management & Budget         County Executive Recommended Operating Budget for Executive Recommended Operating Budget for Executive Recommended Operating Budget for Executive Funds Internal Service Funds         Internal Service Funds Internal Service Funds Included in the annual operating budget of Internal Service Funds Included in the annual operating budget of Internal Service Funds Included in the annual operating budget of Internal Service Funds Included in the annual operating budget of Internal Service Funds Included in the annual operating budget of Internal Service Funds Included in the annual operating budget of Internal Service Funds Included in the annual operating budget of Internal Service Funds Included in the annual operating budget of Internal Service Funds Included in the annual operating budget of Internal Service Funds Included in the annual operating budget of Internal Service Funds Included in the annual operating budget of Internal Service Funds Included in the annual operating budget of Internal Service Funds Included in the annual operating budget of Internal Service Funds Included in the annual operating budget of Internal Service Funds Included in the annual operating budget of Internal Service Funds Included in the annual operating budget of Internal Service Funds Included in the annual operating budget of Internal Service Funds Included in the annual operating budget of Internal Service Funds Internal Servi	tgomery County.
Internal Service Funds	ervice Fund data
Internal Service Funds	dget.
& Budget         Budget         approved operating budget for Mon           Management         County Executive         This dataset includes the Fiscal Yea Executive Recommended Operating Montgomery County.           Management         County Executive         Executive Recommended operating Montgomery County.           Management         Recommended Operating Budget - Internal Service Funds included in the annual operating budget of Service Funds           Management         FY13 Budget - Internal Service Funds           Management         FY14 Budget-Internal Service Funds           Management         Recommended Budget (Capital + Operating)           Management         Recommended Budget (Capital + Operating)           Management         Fiscal Year 2013           Approved Operating Budget         This dataset includes the Fiscal Yea Executive Recommended operating Montgomery County.           Management         Fiscal Year 2014         This dataset includes the Fiscal Yea approved operating Budget           Permitting         Demolition Permits         Data for all Demolition Permit application Approved Operating Budget           Permitting         Demolition Permits         Data for all Bectrical Permit application Approved Operating Budget of Permits           Permitting         Bectrical Building Permits         Data for all Public Right of Way Permits           Services         Permits         Data for all Commercial Bu	
& Budget         Budget         approved operating budget for Mon           Management         County Executive         This dataset includes the Fiscal Yea Executive Recommended Operating Montgomery County.           Management         County Executive         Executive Recommended operating Montgomery County.           Management         Recommended Operating Budget - Internal Service Funds included in the annual operating budget of Service Funds           Management         FY13 Budget - Internal Service Funds           Management         FY14 Budget-Internal Service Funds           Management         Recommended Budget (Capital + Operating)           Management         Recommended Budget (Capital + Operating)           Management         Fiscal Year 2013           Approved Operating Budget         This dataset includes the Fiscal Yea Executive Recommended operating Montgomery County.           Management         Fiscal Year 2014         This dataset includes the Fiscal Yea approved operating Budget           Permitting         Demolition Permits         Data for all Demolition Permit application Approved Operating Budget           Permitting         Demolition Permits         Data for all Bectrical Permit application Approved Operating Budget of Permits           Permitting         Bectrical Building Permits         Data for all Public Right of Way Permits           Services         Permits         Data for all Commercial Bu	ar* 2014 Council-
Management & Budget	
& Budget         Recommended Operating Budget         Executive Recommended Operating Montgomery County.           Management & Budget         County Executive Recommended Operating Budget – Internal Service Funds           Management & Budget         FY13 Budget - Internal Service Funds           Management & Budget         FY14 Budget-Internal Service Funds           Management & Budget         Service Funds           Management & Budget         Recommended Budget (Capital + Operating)           Management & Budget         Fiscal Year 2013           & Budget         Approved Operating Budget           Management & Budget         Fiscal Year 2014           & Budget         Approved Operating Budget           Management & Fiscal Year 2014         This dataset includes the Fiscal Year approved operating Budget           Management & Fiscal Year 2014 & Approved Operating Budget         This dataset includes the Fiscal Year approved operating Budget           Permitting Services         Demolition Permits         Data for all Demolition Permit application and work performed.           Permitting Services         Electrical Building Permits         Data for all Mechanical Permit application and work performed.           Permitting Services         Permits Data for all Commercial Permit application and work performed.           Permitting Services         Data for all Public Right of Way Permits           Permitting S	
Management & Budget   Recommended Operating Budget   Internal Service Fund line-item budget   Approved Operating Budget   Service Funds   Internal Service Funds   Internal Service Funds   Management & Budget   Service Funds   Internal Service F	-
Management & Budget — Recommended Operating Budget — Internal Service Fund line-item budget approved operating budget for FY20 (Internal Service Funds)  Management & FY13 Budget - Internal Service Funds included in the annual operating budget of th	j budget for
Recommended Operating Budget – Internal Service Funds  Management Budget Capital + Operating)  Management Budget Montgomery County.  This dataset includes the Fiscal Yea Executive Recommended operating Montgomery County.  This dataset includes the Fiscal Yea Executive Recommended operating Montgomery County.  This dataset includes the Fiscal Yea Executive Recommended operating Montgomery County.  This dataset includes the Fiscal Yea Executive Recommended operating Montgomery County.  This dataset includes the Fiscal Yea Executive Recommended operating Montgomery County.  This dataset includes the Fiscal Yea Executive Recommended operating Montgomery County.  This dataset includes the Fiscal Yea Executive Recommended operating Montgomery County.  This dataset includes the Fiscal Yea Executive Recommended operating Montgomery County.  This dataset includes the Fiscal Yea Executive Recommended operating Montgomery County.  This dataset includes the Fiscal Yea Executive Recommended operating Montgomery County.  This dataset includes the Fiscal Yea Executive Recommended operating Montgomery County.  This dataset includes the Fiscal Yea Executive Recommended operating Montgomery County.  This dataset includes the Fiscal Yea Executive Recommended operating Montgomery County.  This dataset includes the Fiscal Yea Executive Recommended operating Montgomery County.  This dataset includes the Fiscal Yea Executive Recommended operating Montgomery County.  This dataset includes the Fiscal Yea Executive Recommended operating Montgomery	ant data included in the
Operating Budget - Internal Service Funds	
Internal Service Funds	013.
Management & BudgetFY13 Budget - Internal Service FundsThis dataset includes the Internal Sincluded in the annual operating but included in the annual operating but includes the Fiscal Yea Executive Recommended operating budget and subset proved operating approved operating approved operating approved	
& BudgetService Fundsincluded in the annual operating buManagementFY14 Budget-InternalThis dataset includes the Internal S& BudgetRecommended BudgetBudget Data for both PSP and CIP& Budget(Capital + Operating)Budget Data for both PSP and CIPManagementFiscal Year 2013Executive Recommended operating& BudgetApproved OperatingExecutive Recommended operatingBudgetMontgomery County.ManagementFiscal Year 2014This dataset includes the Fiscal Year& BudgetApproved OperatingBudgetPermittingDemolition PermitsData for all Demolition Permit application and work performed.PermittingElectrical BuildingData for all Electrical Permit application and work performed.PermittingMechanical PermitsData for all Mechanical Permit application and work performed.PermittingPublic Right of WayData for all Public Right of Way Permits including status and work performed.PermittingCommercial PermitsData for all Commercial Building Permits including status and work performed.PermittingCommercial PermitsData for all Commercial Building Permits including status and work performed.PermittingCommercial PermitsData for all Commercial Building Permits including status and work performed.PermittingContractsThe following dataset is a listing of a contracts. This list is updated daily.PublicInformationMC311 RequestsMC311 Requests	
Management & Budget Service Funds Management & Budget Management & Budget  Recommended Budget (Capital + Operating)  Management & Budget  Management & Budget  Fiscal Year 2013 Approved Operating Budget  Management & Budget  Management & Budget  Management  Approved Operating Budget  Montgomery County.  Management & Budget  Montgomery County.  Management & Budget  Montgomery County.  This dataset includes the Fiscal Year 2014 Approved Operating Budget  Permitting  Services  Permitting  Services  Permitting  Services  Permitting  Services  Permitting  Services  Permitting  Permitting  Services  Permitting  Public Right of Way Services  Permitting  Services  Permitting  Permitting  Public Right of Way Services  Permitting  Services  Permitting  Commercial Permits  Data for all Demolition Permit application and work performed.  Data for all Mechanical Permit application and work performed  Data for all Public Right of Way Per including status and work performed  Permitting  Services  Permitting  Commercial Permits  Permitting  Commercial Permits  Data for all Commercial Building Permits  Montgomery County.  This dataset includes the Fiscal Year Executive Recommended Operating  Data for all Demolition Permit application and work performed  Data for all Commercial Building Permits including status and work performed  Permitting  Services  Permitting  Commercial Permits  Data for all Commercial Building Permits including status and work performed  Montgomery County.  Montgomery County.  This dataset includes the Fiscal Year 2014  Approved Operating  Executive Recommended Operating  Executive Re	ervice Fund data
& BudgetService Fundsincluded in the annual operating buterManagement & BudgetRecommended Budget (Capital + Operating)Budget Data for both PSP and CIPManagement & BudgetFiscal Year 2013 	dget.
Management & BudgetRecommended Budget (Capital + Operating)Budget Data for both PSP and CIPManagement & BudgetFiscal Year 2013 Approved Operating BudgetThis dataset includes the Fiscal Year Executive Recommended operating Montgomery County.Management & BudgetFiscal Year 2014 Approved Operating BudgetThis dataset includes the Fiscal Year approved operating budget for MonPermitting ServicesDemolition PermitsData for all Demolition Permit applicated and work performed.Permitting ServicesElectrical Building PermittsData for all Mechanical Permit applicated and work performed.Permitting ServicesMechanical PermitsData for all Mechanical Permit applicated status and work performedPermitting ServicesPublic Right of Way Permitting ServicesData for all Public Right of Way Per including status and work performedPermitting ServicesCommercial PermitsData for all Commercial Building Per 2000, including status and work per formedProcurementContractsThe following dataset is a listing of acontracts. This list is updated daily.Public Information Office311 RequestsMC311 RequestsTechnology2012 Election PollingLocation of all 2012 Election Polling	ervice Fund data
Management & BudgetRecommended Budget (Capital + Operating)Budget Data for both PSP and CIPManagement & BudgetFiscal Year 2013 Approved Operating BudgetThis dataset includes the Fiscal Year Executive Recommended operating Montgomery County.Management & BudgetFiscal Year 2014 Approved Operating BudgetThis dataset includes the Fiscal Year approved operating budget for MonPermitting ServicesDemolition PermitsData for all Demolition Permit applicated and work performed.Permitting ServicesElectrical Building PermittsData for all Mechanical Permit applicated and work performed.Permitting ServicesMechanical PermitsData for all Mechanical Permit applicated status and work performedPermitting ServicesPublic Right of Way Permitting ServicesData for all Public Right of Way Per including status and work performedPermitting ServicesCommercial PermitsData for all Commercial Building Per 2000, including status and work per formedProcurementContractsThe following dataset is a listing of acontracts. This list is updated daily.Public Information Office311 RequestsMC311 RequestsTechnology2012 Election PollingLocation of all 2012 Election Polling	dget.
& Budget(Capital + Operating)Management & BudgetFiscal Year 2013 Approved Operating BudgetThis dataset includes the Fiscal Year Executive Recommended operating Montgomery County.Management & BudgetFiscal Year 2014 Approved Operating BudgetThis dataset includes the Fiscal Year approved operating budget for MonPermittingDemolition PermitsData for all Demolition Permit application and work performed.PermittingElectrical Building ServicesData for all Electrical Permit application and work performed.PermittingMechanical PermitsData for all Mechanical Permit application and work performed.PermittingPublic Right of Way ServicesData for all Public Right of Way Per including status and work performed.PermittingCommercial PermitsData for all Commercial Building PermitsPermittingCommercial PermitsData for all Commercial Building PermitsServicesPermitsData for all Commercial Building PermitsPermittingCommercial PermitsData for all Commercial Building PermitsServicesThe following dataset is a listing of a contracts. This list is updated daily.Public Information Office311 RequestsMC311 RequestsTechnology2012 Election PollingLocation of all 2012 Election Polling	
Management & Budget Approved Operating Budget Approved Operating Budget Montgomery County.  Management & Budget Approved Operating Budget Montgomery County.  Management & Budget Approved Operating Budget Budget Approved Operating Budget Budget Budget Approved Operating Budget Budget Budget Approved Operating Budget Budget Approved Operating Budget Bud	
& Budget Approved Operating Budget Montgomery County.  Management & Budget Approved Operating budget for Mon Budget Approved Operating Budget Approved operating budget for Mon Budget For Mon Budget Approved operating budget for Mon Budget	ar* 2015 County
Management Fiscal Year 2014 & Budget Approved Operating Budget For Monage Approved Operating Budget For Monage Approved Operating Budget Approved Operating Budget For Monage Approved Operating Approved Operating Budget For Monage Approved Operating Approved Operation A	
Management & Budget Approved Operating Approved operating budget for Mon Budget Approved Operating Budget Approved operating budget for Mon Budget Approved operating budget for Mon Budget Approved Operating Approved Operation Approved Operation Approved Operating Approved Operation Approved Operation A	j baaget for
& Budget Approved Operating Budget approved operating budget for Mon Budget  Permitting Demolition Permits Data for all Demolition Permit application and work performed.  Permitting Services Permits Data for all Electrical Permit application and work performed.  Permitting Mechanical Permits Data for all Mechanical Permit application and work performed.  Permitting Public Right of Way Data for all Public Right of Way Permitting Services Permits Including status and work performed.  Permitting Commercial Permits Data for all Commercial Building Permitting Services Data for all Commercial Building Permitting D	ar* 2014 Council
Permitting Services  Podata for all Public Right of Way Per including status and work performed Data for all Commercial Building Permiter Services  Pouloiding status and work performed Contracts  The following dataset is a listing of a contracts. This list is updated daily.  Public Information Office  Technology  Zoro Pelling  Location of all 2012 Election Polling	
Permitting Services Procurement Contracts Services Services Services Procurement Contracts Services	igomery County.
Servicesand work performed.PermittingElectrical BuildingData for all Electrical Permit application and work performed.PermittingMechanical PermitsData for all Mechanical Permit application and work performed.PermittingPublic Right of WayData for all Public Right of Way Permits including status and work performed.PermittingCommercial PermitsData for all Commercial Building Permits including status and work permits.PermittingCommercial PermitsData for all Commercial Building Permits.ServicesData for all Commercial Building Permits.ProcurementContractsThe following dataset is a listing of a contracts. This list is updated daily.Public311 RequestsMC311 RequestsInformation OfficeMC311 RequestsTechnology2012 Election PollingLocation of all 2012 Election Polling	
Permitting Services Permits Data for all Electrical Permit application and work performed.  Permitting Services Procurement Commercial Permits Data for all Public Right of Way Permit including status and work performed Data for all Commercial Building Permit including status and work per	cations, including status
ServicesPermittsand work performed.Permitting ServicesMechanical PermitsData for all Mechanical Permit appli status and work performedPermitting ServicesPublic Right of Way PermitsData for all Public Right of Way Per including status and work performedPermitting ServicesCommercial Permits 2000, including status and work per 2000, including status and work perProcurementContractsThe following dataset is a listing of a contracts. This list is updated daily.Public Information Office311 RequestsMC311 RequestsTechnology2012 Election PollingLocation of all 2012 Election Polling	
Permitting Services  Permitting Services  Permitting Services  Permitting Services  Permitts  Permitting Services  Permitts  Permitting Services  Permitting Services  Permitting Services  Procurement  Contracts  Contracts  The following dataset is a listing of a contracts. This list is updated daily.  Public Information Office  Technology  Amethanical Permit applists status and work performed including status and work performed and a permit services  Data for all Public Right of Way Permit including status and work performed and a permit services  Data for all Commercial Building Permit services  The following dataset is a listing of a contracts. This list is updated daily.  MC311 Requests  MC311 Requests  Location of all 2012 Election Polling	ations, including status
Services Public Right of Way Data for all Public Right of Way Per including status and work performed Permitting Permitting Services Procurement Contracts The following dataset is a listing of a contracts. This list is updated daily.  Public Information Office Technology 2012 Election Polling Location of all 2012 Election Polling	
Permitting Services Permits Data for all Public Right of Way Per including status and work performed permitting Services Procurement Contracts The following dataset is a listing of a contracts. This list is updated daily.  Public Information Office Technology Data for all Public Right of Way Per including status and work per permitting Data for all Commercial Building Permitting Services The following dataset is a listing of a contracts. This list is updated daily.  MC311 Requests MC311 Requests Technology Data for all Public Right of Way Per including status and work permitting and work permitting status and work permitting and work perm	ications, including
ServicesPermitsincluding status and work performedPermitting ServicesCommercial Permits 2000, including status and work per 2000, including status and work perProcurementContractsThe following dataset is a listing of a contracts. This list is updated daily.Public Information Office311 RequestsMC311 RequestsTechnology2012 Election PollingLocation of all 2012 Election Polling	
ServicesPermitsincluding status and work performedPermitting ServicesCommercial Permits 2000, including status and work per 2000, including status and work perProcurementContractsThe following dataset is a listing of a contracts. This list is updated daily.Public Information Office311 RequestsMC311 RequestsTechnology2012 Election PollingLocation of all 2012 Election Polling	mit applications,
Permitting Services  Commercial Permits Data for all Commercial Building Permits 2000, including status and work permits The following dataset is a listing of a contracts. This list is updated daily.  Public Information Office Technology  2012 Election Polling  Data for all Commercial Building Permits And Andrews Andrews  The following dataset is a listing of a contracts. This list is updated daily.  MC311 Requests  Location of all 2012 Election Polling	• •
Services   2000, including status and work per	
Procurement Contracts The following dataset is a listing of a contracts. This list is updated daily.  Public Information Office Technology 2012 Election Polling Location of all 2012 Election Polling	
Public 311 Requests MC311 Requests Information Office Technology 2012 Election Polling Location of all 2012 Election Polling	
Public 311 Requests MC311 Requests Information Office Technology 2012 Election Polling Location of all 2012 Election Polling	
Information Office Technology 2012 Election Polling Location of all 2012 Election Polling	
Office   Location of all 2012 Election Polling   Location of all 2012 Election Polling	
Technology 2012 Election Polling Location of all 2012 Election Polling	
	» Dio o o displication de s
Sanuage	j Places, including the
Services Places Early Voting Centers.	
Services   reported to Montgomery County, Mi	D Cable Office
Technology Services Cable Complaints This data set provides information or reported to Montgomery County, MI	

Technology Services	Cable Inspections	This data set provides information on inspections performed by the Montgomery County Cable Office since September 1, 2010.
Toohnology	Fire Stations	
Technology Services	Fire Stations	Address and Locations for all Fire Stations in Montgomery County, MD.
Technology	Geographic data:	Address and locations for Health & Human Services
Services	Health & Human Services (HHS) Facilities	(HHS) Facilities in Montgomery County, MD.
Technology Services	Geographic data: Library locations	Locations of all Montgomery County, MD Public Libraries.
Technology Services	Geographic data: Post Offices	Address and Locations for Post Offices in Montgomery County, MD.
Technology Services	Public Schools	Address and Locations of all Public Schools in Montgomery County, MD.
Technology Services	Transmission Facilities Application Status & Location	Information on all transmission facility applications (new tower or attachments) filed with the Montgomery County Cable Office.
Technology Services	2014 Early Voting Centers	2014 Early Voting Centers
Technology	Hospital Locations	Address and Locations for Hospitals in Montgomery
Services		County, MD and the immediate vicinity.
Technology	Election Polling Places -	Geographic data: locations of election polling places for
Services	2012	the 2012 election
Transportation	Parking Garage and Lot Locations	Parking space inventory information for Montgomery County Public Parking Facilities
Transportation	Parking Garage Space Availability	"Real-time" parking space availability for Montgomery County Public Parking Facilities. Data includes only facilities equipped with automated vehicle counting systems.
Board of Elections	Election records (polling place and call center data)	Election activity records (polling place and call center data)
Housing & Community Affairs	Code Housing Code Enforcement	Code Enforcement Inspections, Violations, and Service Requests
Liquor Control	Liquor Stores	County retail stores with location, hours, inventory
Management & Budget	CIP Budget	CIP Budget
Permitting	Agency Service	Complaints submitted to DPS for investigation and
Services	Requests	possible enforcement
Permitting	Electrical Business	Data for all Electrical Business License Permit
Services	Licenses	applications.
Permitting Services	Inspections	Inspections performed for issued permits.
Permitting Services	Residential Permit	Data for all Residential Building Permits issued since 2000, including status and work performed.
Permitting Services	Special Protection Area	This dataset tracks reviews for development in all SPAs.
Permitting	Stormwater Concept	A stormwater management concept is a statement or
Services		drawing, or both; describing how stormwater runoff from a proposed development will be controlled to minimize damage to neighboring properties and receiving streams

		and to also prevent the discharge of pollutants into surface
		waters.
Permitting	Commercial Fast Track	Commercial alteration permits issued through DPS Fast
Services	Permits	Track process
Permitting	Plan reviews	Plan reviews completed by permit
Services		
Police	Crime Data	Information would include crime data including type,
Department		date/time, location, race, gender and arrest information. It
		would not include victim, suspect or investigative report
		information.
Police	Traffic Violations	This dataset contains traffic violation information from all
Department		electronic traffic violations issued in the County.
Public	Maryland Public	Publishing responses to MPIA requests
Information	Information Act (MPIA)	
Office	Request Responses	
Technology	Census Block Group	The groupings of two or more Census Blocks
Services	·	
Technology	Colleges & Universities	Colleges & Universities
Services	, and the second	
Technology	Park and Ride Lots	Park and Ride Lots Map
Services		'
Technology	Bus Stops, Metro Bus	WMATA Metro Bus Stops
Services	1 ,	'
Technology	Police Districts	The 6 Police Districts
Services		
Technology	Police Stations	The 6 Police Stations
Services		
Technology	Parking Lots	Parking Lots
Services		
Technology	Regional Services	Regional Services Centers Map
Services	Centers	
Technology	Regional Services	The 5 Regional Services areas of the County
Services	Regions	
Technology	Urban Districts	Urban Districts
Services		
Technology	Parking Districts	Parking Districts
Services		
Technology	Police Beats	Police Beats
Services		
Technology	Police Reporting Areas	Police Reporting Areas
Services		
Technology	Private Schools	Private Schools
Services		
Technology	Recreation Areas	Recreation Areas
Services		
Technology	Swimming Pools, Public	Swimming Pools, Public
Services		
Technology	Street Centerlines	Single-line representation of County roadways with
Services		hundred-blocks & various service area IDs
Technology	WSSC Map Grids	WSSC Map Grids
Services		'
Technology	Parking Districts	Parking Districts
Services		

Technology	Post Offices	Address and Locations for Post Offices in Montgomery
Services		County, MD.
Technology	Fire Hydrants	Sources: WSSC, City of Rockville. Extensive QC by
Services		MCFRS
Technology	Neighborhoods	Neighborhoods
Services		
Technology	Congressional Districts	Congressional Districts in Montgomery County
Services	in Montgomery County	
Technology	Business Parks	Business Parks
Services		
Technology	Census Blocks	The most basic population tabulation unit, typically
Services		corresponding to a city block
Technology	Libraries	Locations of all Montgomery County, MD Public Libraries.
Services		
Technology	Liquor Stores	Liquor Stores
Services	2.400. 010.00	
Technology	Census Tracts	US Census Bureau defined population tabulation unit,
Services		roughly 6000 residents to a Tract
Technology	Cemeteries	Cemeteries
Services	Cemeteries	Cemeteries
Technology	Fire Station Areas	Fire Station Areas
0,	File Station Aleas	File Station Aleas
Services	Lagislativa Districts in	La siglativa Districta in Mantagaran County
Technology	Legislative Districts in	Legislative Districts in Montgomery County
Services	Montgomery County	M. C. C. C.
Technology	Metro Stations	Metro Stations
Services		
Technology	County Boundary	County Boundary
Services		
Technology	Hospitals	Address and Locations for Hospitals in Montgomery
Services		County, MD and the immediate vicinity.
Technology	Councilmember	The 5 Councilmember Districts of the County
Services	Districts	
Transportation	Parking Rates	Rates and statistics data
Transportation	Schedule of Leaf	Provide county residents scheduled leaf collection per
	Collection	area and subarea.
Transportation	Ride on Service	Ride on delays, service interruptions, etc.
•	Delays/Issues	
Community	Available Public	List of all available public facilities with address
Use of Public	Facilities	·
Facilities		
Community	All Community Use of	All community use in public facilities including hours of use
Use of Public	Public Facilities	
Facilities		
Consumer	New Home Builder	This data consists of all active new home builder license
Protection	Licenses	holders. OCP does not license home improvement (ex.
0.000.011	2.001.000	repair, remodeling, partial replacement, addition, or
		modernization, of existing structure) contractors.
County	Code Enforcement	List of Citations by department, drill down to home area by
•	Code Emorcement	zip code
Attorney	Litigation Casa	,
County	Litigation Case	Summary of litigation case disposition
Attorney	Closeouts	

County Executives	eTravel	Non-local travel expenses approved for employees
Office		
Finance	Real Property Tax	Property Tax Data
Fire & Rescue Services	MCFRS Incidents by Station	This dataset contains the monthly summary data indicating incident occurred in each fire station response area. The summary data is the incident count broken down by call type group for each fire station response area.
Health & Human Services	Mortality Rates/Population Health Measures	PHS Planning and Epidemiology receives an annual data file of Montgomery County resident deaths registered with Maryland Vital Statistics Administration.
Health & Human Services	Licensed Nursing Homes	Matrix of Geocoded locations and attributes of nursing homes with State score of 1-5
Liquor Control	DLC Licensee Data	Provide a listing of current Liquor licensees
Permitting Services	Home Occupation Certificates	Certificates issued for the operation of a business in a residence
Permitting Services	Gaithersburg Commercial Building Impact Taxes	Impact taxes for commercial permits in Gaithersburg
Permitting Services	Gaithersburg Residential Building Impact Taxes	Impact taxes for residential permits in Gaithersburg
Permitting Services	Rockville Commercial Building Impact Taxes	Impact taxes for commercial permits in Rockville
Permitting Services	Rockville Residential Building Impact Taxes	Impact taxes for residential permits in Rockville
Permitting Services	Floodplain study	A floodplain study is performed to establish the 100-year floodplain limits within or near a development in order to preserve the natural resources within the 100-year floodplain, to protect property and persons, and to apply a unified, comprehensive approach to floodplain management.
Permitting Services	Agricultural Producers Certificates	Licensed Agricultural Producers
Police Department	Internal Affairs Allegations	Allegations brought to the attention of the Internal Affairs Division either through external complaints or internal complaint or recognition.
Police Department	Daily Arrests	This dataset provides the public with arrest information from the Montgomery County Central Processing Unit (CPU) systems.
Procurement	Active Solicitations	Formal and informal open solicitation listing that are currently advertised
Procurement	Awarded Solicitations	Solicitations that resulted in a contract award
Procurement	Closed Solicitations	Formal and informal closed solicitation listing
Procurement	Construction Contracts	Active County construction contract listing
Procurement	Living Wage Contracts	Active contracts with living wage requirement (prime & services other than construction contracts only)
Procurement	LSBRP Active Solicitations	Formal, informal, and open solicitation listing that are currently advertised for Local Small Business Reserve Program (LSBRP)
Procurement	LSBRP Closed Solicitations	Formal and informal closed solicitation listing for Local Small Business Reserve Program (LSBRP)

Procurement	LSBRP Contracts	Active County Contracts resulted from a Local Small Business Reserve Program (LSBRP)
Procurement	Non-Profit Contracts	Active County non-profit contract listing
Procurement	Prevailing Wage	Active contracts with prevailing wage requirement (prime &
	Contracts	construction service Only)
Procurement	Solicitations	Listing of all active and closed Montgomery County
		solicitations issued in the past 7 years
Recreation	Winter Programs	Winter Programs
Department	3	
Recreation	Summer Camps	Summer Camps
Department	'	'
Recreation	Open Gym Activities	Recreation Spring Open Gym Activities
Department	Spring	
Recreation	Summer Programs	Summer Programs
Department		
Recreation	Spring Programs	Spring Programs
Department		
Technology	Places of Worship	Places of Worship
Services	·	·
Technology	County Wi-Fi Locations	Wireless Access Points around the County
Services		·
Technology	Health & Human	Address and locations for Health & Human Services
Services	Services (HHS)	(HHS) Facilities in Montgomery County, MD.
	Facilities	
Technology	Senior Centers	Senior Centers
Services		
Technology	Enterprise Zones	Enterprise Zones
Services		
Technology	MC Government	MC Government Facilities
Services	Facilities	
Technology	Lodging	Lodging
Services		
Technology	MARC Train Stations	MARC Train Stations
Services		
Technology	YMCA	YMCA
Services		
Technology	Bikeways	Bikeways
Services		
Technology	Shopping Centers	Shopping Centers
Services		
Technology	Park and Ride Lots	Park and Ride Lots Map
Services		
Transportation	Parking Tickets	Data on parking tickets
Agriculture	Easement	Landowners voluntarily give up their development rights in
		exchange for various financial incentives.
Agriculture	Annual Farm Tours	local farms and participating residents to indulge in
		seasonally fresh food.
Agriculture	Geographic	Land Conservation and the preservation of farmland for
	Representation of	future food and fiber production.
	Reserves	
Community	RSC Locations and	Location, hours of operation, services provided
Engagement	Hours	
Cluster		

Consumer	Commercial Parking	Inventory of Commercially Owned Parking lots
Protection	Lots	Thirding of Commercially Owned Larking lots
Consumer Protection	OCP Licensing	This database contains licensee information for second hand personal property dealers in Montgomery County. Data includes licensee name and contact information, business name and contact information, license status, payments and comments.
Consumer Protection	Second Hand Personal Property	Second Hand Personal Property Owners
Correction and Rehabilitation	Correctional Facility Average Daily Population	This dataset contains Accumulated monthly with details from Pre-Trial Average daily caseload * Detention Services, Average daily population for MCCF, MCDC, PRRS and Pre-Release average daily population for the last 3 calendar years. Update Frequency: Monthly
County Executives Office	Executive Orders	The authority granted to the County Executive by law to take a certain specific action or the means by which the County Executive exercises his general executive powers. An order generally directs a specific single action rather than establishing rules and standards.
Emergency Management & Homeland Security	FEMA Disaster Reimbursements	A list of disasters from 2000 - Present in which Montgomery County received FEMA reimbursements
Emergency Management & Homeland Security	Shelter Activation Status	This dataset will connect the shelter data on WebEOC (the Countys emergency management system) with the dataMontgomery site to allow users to view information about shelters open during an emergency when a shelter is activated in WebEOC
Employee Retirement Plans	Deferred Compensation Plan (DCP) participants	Deferred Compensation Plan (DCP) participants
Environmental Protection	Noise complaints	Noise complaints initiated by citizens through 311 or web form
Environmental Protection	Rainscapes Rewards	Types and location of rainscapes installed
Environmental Protection	Stream Restoration Map	A location of all stream restoration projects in the county
Environmental Protection	Stormwater facilities	inventory of stormwater facilities - mapped as well
Environmental Protection	Stream Restoration Map	A location of all stream restoration projects in the county
Environmental Protection	Tree planting locations	A map of locations of trees planted from funds generated by the Tree Canopy Law.
Environmental Protection	Water Quality Stream Map -water level	Event driven based on monitoring events. This dataset contains data that are used to track conditions in our streams. A portion of this data is used to meet MS4 permit requirements.
Environmental Protection	Water Quality Protection Charges	this data is used to track conditions in our streams. A portion of this data is used to meet MS4 permit requirements.
Ethics Commission	Lobbying Semi-Annual Activity Reports	Shows all expenses and revenues of registered lobbyists in Montgomery County for a six-month period
Ethics Commission	General Outside Employment	Displays all Outside Employment approvals for non-police County employees

Finance	Bag Tax	Store names, numbers of bags, revenue collected
Finance	Property Tax Credits	Property Tax Credits
Housing & Community Affairs	MPDU	Moderately Priced Dwelling Unit program administration
Housing & Community Affairs	Multi-family Housing Loans	Housing development and rehab loans
Human Rights	Calendar of Events	Committee on Hate Violence, Human Rights Commission, Inter-Agency Fair Housing Coordination Group
Liquor Control	Product Purchases by DLC	Will list items by department and category that have been purchase by DLC, will display in case units only.
Liquor Control	Special Order Fulfillment	Log of last months time taken to fulfill special orders in days
Liquor Control	Store Inventory and sale items	Provide a listing of inventory items that will display store quantity and sale prices
Liquor Control	Sales Data (warehouse and stores)	A listing of sales data by item and department updated monthly
Management & Budget	Fiscal Revenues	Details all revenue by agency, fund type, and fund. The revenue schedules include data for the following County agencies: MCG, Debt Service, MCPS, Montgomery College, and M-NCPPC. Not included are: WSSC, HOC, and the Montgomery County Revenue Authority.
Permitting Services	Development Standards Variance	Prior to requesting a variance at the Board of Appeals, a "denied building permit" is required. This dataset contains those records. Information on the variance is not contained in this dataset and is held at the Board of Appeals.
Permitting Services	Regular Route Vendors License	Licenses for vendors selling goods on a regular route
Permitting Services	Site Specific Vendors License	Licenses for vendors selling goods at a specific site
Permitting Services	Floodplain District Permits	Permits issued to control floodplain development
Permitting Services	Door to Door Vendors License	Licenses for vendors selling goods door to door
Police Department	Community Policing	Police community events
Public Libraries	Library Inventory	Library Inventory
Recreation Department	Open Gym Activities Fall	Recreation Fall Open Gym Activities
Recreation Department	Open Gym Activities Summer	Recreation Summer Open Gym Activities
Recreation Department	Open Gym Activities Winter	Recreation Winter Open Gym Activities
Technology Services	Board of Education Districts	The 5 Board of Education Districts
Technology Services	Building Footprints	The building footprints, including sheds
Technology Services	Inventory of created Cable Content/Programs	Inventory of created Cable Content/Programs

Technology	Rail Lines	Freight and commuter rail line
Services		
Technology	Recreation Centers	Recreation Centers
Services	Agriculture Transfer Tax	1000 present agricultural transfer toyon callected in the
Agriculture	Agriculture Transfer Tax collected	1980-present agricultural transfer taxes collected in the County
Agriculture	Cumulative Agriculture	1980-present cumulative acres of land protected by
	Easement Acres	easement by fiscal year
Agriculture	Agricultural	1980-present trends of TDR [transfer development rights]
	Development Rights	and acres
	Transfers	
Agriculture	Total Assessed	1980-present data of total acres of agriculturally assessed
	Agricultural Acres	properties in the County
Board of	FY18 Early Voting	2018 Early Voting locations in Montgomery County,
Elections	Centers	subject to approval by the Maryland State Board of
		Elections. For more information, see www.777vote.org.
Community	Community Use MCPS	List of all available public facilities with address, Add
Use of Public	Center Information	Facility (room) descriptions for Gyms, All Purpose rooms
Facilities		/Cafeteria, Auditorium (High School), ongoing MCPS field
		inventory and links to GIS data.
Consumer	Registration Database -	Database of Radio, Television & Appliance Repair and
Protection	Radio, Television &	Installation service providers in Montgomery County
	Appliance Repair and	
	Installation	
County	Appeals statistics	Appeals case wins/losses
Attorney		
Emergency	Alert Montgomery Data	Various statistics on Alert Montgomery including sign-ups
Management		and device types.
& Homeland		
Security		
Environmental	Solid Waste Customer	311 data specific to solid waste-related SRs, could have
Protection	information	granular location data
Finance	Top 250 Employers	250 largest employers in the county
Finance	eCigarette Excise Tax	Contains information of excise taxes paid by distributors
	-	that sell e-cigarettes.
Health &	Licensed Pool	Licensed Swimming Pools include, public pools, spas,
Human	Inspections	beaches and spray attractions intended for recreational
Services		and therapeutic use.
Health &	Medical Facilities	Locations of clinics, program locations for medical and
Human		dental services
Services		
Human	MCG Open Positions	A list of open positions and classifications available in the
Resources	(Position Dashboard,	County. Vacant vs filled positions, # of vacant positions,
	Position Inventory)	salaries associated with each, open positions by
		department
Management	Grant data	Grants Database
& Budget		
Permitting	Bed & Breakfast	Licensed Bed and Breakfast Businesses
Services	Lodging Certificates	
Permitting	Electrical Apprentice	Licenses issued to apprentice electricians
Services	Licenses	
D a mas !44!.a a:		
Permitting Services	Journeyman Electrician Licenses	Licenses issued to journeymen electricians

Permitting	Limited Electrical	Licenses issued to electrical businesses that are restricted
Services	Business Licenses	to a specific type of electrical work or electrical work
OCIVIOCS	Dusiness Electises	performed in a specific location (e.g., on-site maintenance
		for apartment buildings)
Permitting	Master Electrician	Licenses issued to Master Electricians who may perform
Services	Licenses	any type of electrical work throughout the County
Permitting	Limited Master	Licenses issued to Master Electricians that are restricted
Services	Electricians Licenses	to specific types of electrical work (e.g., heat/air
OCIVICOS	Liceticians Licenses	conditioning, signs, or telephones) or specific locations
		(e.g., apartment buildings)
Police	Crash - Drivers	All crashes involving drivers, one record per driver.
Department	Clasii Diiveis	This orderies involving drivers, one record per driver.
Police	Crash - Non-Motorists	All crashes involving non-motorists, one record per non-
Department	Crash Hon Weterists	motorist.
Police	Crash - Incidents	All crashes, one record per incident.
Department	Grasii inclaents	7 th orasines, one record per moldent.
Police	MCPD Bias Incidents	MCPD Bias Incidents
Department	Mor D Dias including	NOT D DIAG INCIDENTS
Police	Animal Services shelter	This dataset contains a list of shelter animals that are
Department	information (Adoptable	ready to be adopted from the Montgomery County Animal
Беранинени	Pets)	Services and Adoption Center at 7315 Muncaster Mill Rd.,
	1 613)	Derwood MD 20855.
Public	Branch Technology	Identifies which branches have the following services and
Libraries	Services available	resources available: Early Literacy and afterschool
Libraries	Services available	computers, complement of Public Computers, 3D printers
Public	ACE GO! Kits	Value is total circulation of All Children Excel Go! Kits in
Libraries	circulation	fiscal year
Public	Branch Special Lending	Identifies which branches have the following services and
Libraries	Collections available	resources available: Go! kits, eReaders, laptops
Public	All Children Excel Early	Value for annual number of programs held throughout
Libraries	Literacy Programs	MCPL that provide Early Literacy skills.
Public	Librarian visits to	Value is the total number of visits by librarians to schools
Libraries	schools and day care	and day care centers during fiscal year
Librarios	centers	and day sails sometis during hosar your
Public		Value is the total number of sessions on MCPL AWE Early
Libraries	Literacy Digital Learning	Literacy and School Readiness computers
2.0.4.100	stations	Zitoracy and concernicadiness computers
Public	Hours of All Children	Number of hours that MCPL All Children Excel Discovery
Libraries	Excel Discovery Room	Rooms for Early Literacy and School Readiness were
	use	booked in the fiscal year
Public	All Children Excel Early	Value of annual attendance at All Children Excel Early
Libraries	Literacy Program	Literacy Programs that provide early literacy skills for
<del>-</del>	attendance	children and caregivers
Recreation	Open Gym Activities	Recreation Summer Open Gym Activities
Department	Summer	, ,
Recreation	Fall Programs	Listing of programs offered of fall activities
Department	3	3 , 3
I echnoloav	METRO Rail Lines	WMATA Metro rail lines
Technology Services	METRO Rail Lines	WMATA Metro rail lines
0,	METRO Rail Lines  Municipalities	WMATA Metro rail lines  All Incorporated Places in MC

Technology Services	Zip Codes (Map Service)	This dataset contains all zip codes in Montgomery County. Zip codes are the postal delivery areas defined by USPS. Zip codes with mailboxes only are not included.
Technology Services	Geographic data: Zip Codes (Shape File)	This dataset contains all zip codes in Montgomery County. Zip codes are the postal delivery areas defined by USPS. Zip codes with mailboxes only are not included.
Technology Services	Neighborhoods	MC is divided into 60+ neighborhoods 10 years ago RSC directors and Police representatives.
Technology Services	2018 Polling Places	Election Precincts and Polling Place Map- Starting 2014
Technology Services	Fibernet building connections	Buildings connected to Fibernet
Transportation	Road closures during storms with the reasons for the closures and current status	Provide county residents information concerning road closures throughout the county
Transportation	Emergency Routes	DOT Emergency routes
Health & Human Services	Food and Pool Plan Review	All applications for plan review of food facilities and pools made available for WSSC access. Public will also have access. Will include location address, owner, assigned EHS, type of facility, etc. Currently under development.

## **Appendix B: Initial Dataset Inventory Process**

Montgomery County has 31 Executive Branch departments, offices and agencies, which collectively employ more than 600 applications, databases, and spreadsheets from which "data" may be derived. Early efforts to collect datasets for inclusion on the open data platform included surveying departments on what they considered to be high value data, and researching what information was requested most often by residents and the press via formal Maryland Public Information Act (MPIA) requests.

However, in order to comply with the Open Data Act's requirement for a full inventory of government data, Montgomery County needed to develop a systematic approach to identify, inventory, prioritize and queue up datasets for publication.

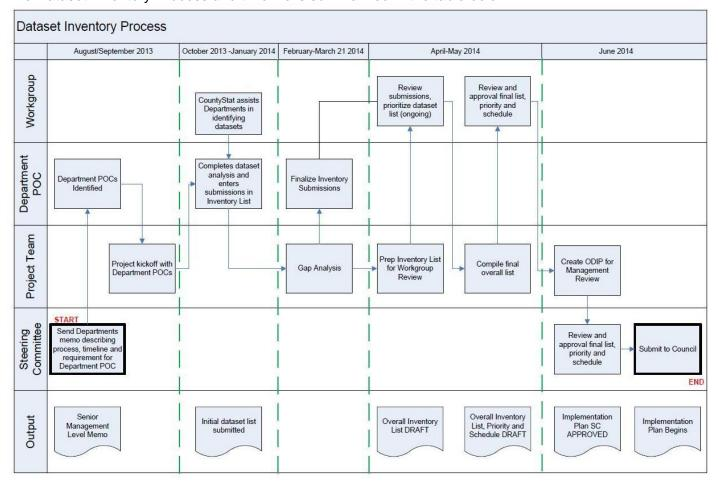
Each County Department was asked to identify a Point of Contact (POC) with whom the dataMontgomery Workgroup would interface. One POC was identified per Department, and assigned the responsibility of compiling the dataset inventory for their Department. The team invested in each POC, educating them on open data concepts, joint data sharing and sensitive/confidential data awareness through webinars and office hours. POCs could be either technical or business people who own the data being proposed for publication. Monthly meetings were held with all POCs to review expectations, answer questions, demonstrate the value of open data, and educate them on different aspects of confidential and sensitive data. Once the POCs were established, a team was put together to assist them with their inventorying efforts. This team was comprised of CountyStat performance experts, the dataMontgomery project manager, a dataMontgomery project lead and the Chief Innovation Officer.

CountyStat hosted individual brainstorming sessions with each department, and sometimes individual divisions within larger departments, to draw out a list of dataset candidates. POCs were encouraged to bring others from their department (if technical, bring a business person, and vice versa). These brainstorming sessions used the following as jump-off points for discussion: the department's website (the core mission of the department plus any reports or information posted there); the department's annual performance plan document that lists its Headline Performance Measures and other data; any existing inventory of systems, applications, databases, etc.; the existing dataMontgomery web portal; and the open data web portals of other governments. The outputs of these brainstorming sessions were captured and fed back to departments to stimulate further data exploration within their department.

To facilitate the collection of dataset candidates, DTS created an online intake form for departments to submit the dataset candidates developed based on the brainstorming sessions and subsequent internal work. Initially, this form yielded over 300 dataset submissions. A Gap Analysis was performed comparing submissions with department core function, systems, and performance measures. After being notified of the Gap Analysis and follow-up meetings with team members, departments submitted additional datasets. To date, over 500 datasets were submitted for consideration.

At the same time as this internal view of data inventory was occurring, Montgomery County also looked externally to our residents. Community outreach events were conducted where residents could engage in conversations with County staff regarding the datasets that interested them and the potential ways they could put the data to use. In promoting these Town Hall events, presentations were made at many high schools to help engage youth in the process. The feedback from these town halls was captured and reported out in the County's Innovation Program blog as well as Twitter. Also, some subject matter-specific workshops were held on topics such as public safety and transit. For example, multiple Neighborhood Watch groups and representatives from the Montgomery County Police Department (MCPD) met to discuss crime data priorities. This feedback was captured and made part of the prioritization process.

## The Dataset Inventory Process and timeline is summarized in the table below.



## Appendix C: dataMontgomery Inventory for Fiscal Year 2019

The table below lists all datasets to be published in FY19. This table of information is published as a dataset on the dataMontgomery website. Link provided.

Link: https://data.montgomerycountymd.gov/Government/FY19-Datasets-ODOM-Appendix-C/3qqs-ekti/data

Department	Dataset Name	Description
Board of Elections	Election calendar - dates and deadlines	Election calendar - dates and deadlines
Consumer Protection	Registration database - MVR & Towing	This database contains registration information for Motor vehicle repair and towing businesses. Data includes registrant\s name and contact information, business name and contact information, towing storage facility location, and fee & license status.
Correction and Rehabilitation	Bookings	The number of bookings is tracked through the CRIMS system
Correction and Rehabilitation	Number of security incidents	Security incidents are broken out under the Director\s county stat performance plan as follows: Number of in appropriate releases, number of escapes from PRRS, number of escapes returned to PRRS, number of inmate suicides, number of jail escapes. This data is manually captured and is numbered as a whole number
County Executives Office	National Association of Counties (NACo) Achievement Awards	NACo awards received by Montgomery County for outstanding programs
County Executives Office	Public Hearings	A public hearing is a forum established to secure information from citizens and groups.
Emergency Management & Homeland Security	Alert Montgomery Statistics Data	Dataset contains counts of of email and text notifications sent out through the Alert Montgomery
Emergency Management & Homeland Security	Departmental Emergency Support Function Responsibilities	This chart shows which departments have primary or support responsibility for the countys Emergency Support Functions within the countys Emergency Operations Plan
Environmental Protection	Building Energy Benchmarking results	Building and energy metrics resulting from the County Benchmarking Law.
Environmental Protection	Illegal Dumping	A location of illegal dumping cases handled by the department
Environmental Protection	Refuse & Recycling map of service areas	Refuse and Recycling map of routes serviced by County contracted licensed haulers.
Finance	Business Personal Property	Business Name and Address
General Services	Fleet - County Managed Fuel Sites	County managed fuel sites
General Services	Fleet - Equipment Inventory	Fleet equipment (vehicle) inventory and status (readiness)
General Services	Fleet - Fuel Consumption	Public and County fuel consumption by fuel type

General	Utility Usage	Utility usage for County facilities - including electricity, gas,
Services	Othity Osage	water, etc.
Health &	Adult Protective	data would show the total number of adult protective service
Human	Services (APS)	cases in a quarter and break it down by type (exploitation,
Services	Investigations	abuse, neglect)
Health &	Bodyworks Licensing	Bodywork is the practice of using one's hands to apply
Human	Bodyworks Licensing	pressure on an individual's fully clothed body or bare feet to
Services		affect the electromagnetic energy, energetic field, or energy
00171000		meridians of the human body. Bodywork includes the practice
		of reflexology or acupressure.
Health &	Child Welfare	data would show the total number of Child Welfare Service
Human	Services (CWS)	cases broken down by type of allegation/investigation
Services	Investigations	ganon as may type or anoganon minoonganon
Health &	Food Assistance	Dataset and map of food assistance providers and RideOn
Human	Providers	bus stops
Services		'
Health &	Holiday Giving	Referrals by zip code for Thanksgiving and December
Human	Project of	requests for assistance - may include overall referrals,
Services	Montgomery County	referrals by language spoken, numbers of children, etc.
Health &	Senior Nutrition	data would be submitted quarterly for congregate meal sites
Human	Program	and home delivered meal sites. We would share the number
Services		of people served and the number of meals served. For
		congregate sites we could share the data by congregate meal
		site.
Health &	SNAP Caseloads	Historical average caseloads
Human		
Services	<del>                                     </del>	0 1:4 1:4 11 0174
Housing &	Landlord-Tenant	Complaints administered by OLTA
Community	Cases	
Affairs Housing &	Residential Rental	Rental licenses for multi-family, single family, condos, and
Community	Licensing	accessory apartments
Affairs	Licensing	
Human	Group Health Plan	Enrollment data, by plan, plan type (in-network, out of area),
Resources	Enrollment Rate	member type, etc
Human	Group Health Plan	Group health Plan rates currently available on the website
Resources	Rates	2.5 Lp Sain Flatto Sain Shirty available on the Hobbito
Human	Live Well Report	Wellness Activities, Programs and Participation Results
Resources		
Human	Personnel	Comprehensive review of general information concerning the
Resources	Management Review	size and composition of the County government workforce;
		employee turnover rates and reasons for turnover; and
		information concerning the comparability of County salary
		ranges with those of public and private sector organizations in
		the Washington/Baltimore metropolitan area.
Human	Position	Provides demographic information for Montgomery County
Resources	Dashboard/PMR	employees.
	Dashboard,	
	Demographic	
	Information	
Human	Position/PMR	Report, by various demographic measures, for MLS
Resources	Dashboard, MLS	employees.
	Demographic Report	

	15 % ()/	
Human Resources	Recruitment Year End Report	Statistics related to the hiring process, including # of resumes received, job announcements, new hires (FT/PT, merit vs temp), average time to fill positions, number of hiring
		managers, etc.
Human Resources	Workforce by generation -PMR	Workforce by generation
Legislative Branch	Montgomery County Council Resolutions	A Resolution is a written motion adopted by the Montgomery County Council.
Legislative Branch	Montgomery County Council Zoning Text Amendments/ Ordinances	A zoning text amendment is a procedure that changes the written provisions of the ordinances contained in the Zoning Code. This dataset provides a description of the ZTA. when it was introduced; resolution number; sectional map amendments, etc.
Permitting Services	Benefit Performance Licenses	Licenses issued for conducting benefit performances
Permitting Services	Construction Activity - Commercial	Commercial permit for construction activity
Permitting Services	Construction Activity - Demolition	Demolition permit for construction activity
Permitting Services	Construction Activity - Public Right-of-Way	Right of way permit for construction activity
Permitting Services	County Well Permits	Permits issued for potable wells
Permitting Services	Fire Alarm Permits	Permits issued for the installation of fire alarm systems
Permitting Services	Fire Protection Systems	Permits issued for the installation of fire protection systems
Permitting Services	Sign Permits	Permits issued for the installation of an exterior sign
Permitting Services	USE & OCCUPANCY CERTIFICATES	Certificates issued for approval of the space to be used prior to opening any business in Montgomery County or inhabiting any residential dwelling
Police Department	Police 911 CAD calls for service	Daily 911 CAD calls
Procurement	Bid Tabulations	Newly open Invitation for Bid (IFB) solicitations
Public Libraries	Branch Facility Services available	Identifies which branches have the following services and resources available: Wi-Fi access, mobile charging stations, collaboration rooms, Discovery Rooms, Makerspaces
Public Libraries	branch phone number	Phone number that public can use to reach branch
Public Libraries	Branch TTY phone number	When available, this dataset lists the TTY number (a special device that helps those hard or hearing or are speech impaired use the telephone to communicate) of branches.
Public Libraries	Building GSF	Gross square footage of each branch
Public Libraries	Bus Stops	Identifies which Ride On and Metrobuses are within walking distance of branches
Public Libraries	closest bike share	location of closest bike share bike rack (can be very far away)
Public Libraries	Closest Metro Stop	Identifies if there is a Metro station within walking distance
Public Libraries	World Language Collection	Identifies which branches have collections in foreign languages

Technology	Golf Courses	Locations of public golf courses
Services		
Transportation	DOT Data Requested via MC311	Requests from MC311 for data regarding DOT
Transportation	Pavement Condition Index (PCI)	Pavement Condition Index (PCI)/

## Appendix D: dataMontgomery Inventory for FY20 and Beyond

The prior sections of this document detailed the datasets already available on the dataMontgomery website and the datasets scheduled for publication in the coming fiscal year. The remaining datasets identified in the dataset inventory process are detailed in the table below. These datasets are scheduled for publication in Fiscal Year 2020 or later, based on their priority rankings.

Datasets in the lowest priority categories will be evaluated to ensure resources expended to publish the dataset are justified before they are scheduled for publication. It is expected that not all datasets will be published.

The table is sorted by Department, then by priority (highest to lowest). The complete inventory of datasets is published as a dataset on the dataMontgomery website.

Link: <a href="https://data.montgomerycountymd.gov/Government/ODOM-Appendix-D-dataMontgomery-Inventory-for-FY20/3jag-en2c/data">https://data.montgomerycountymd.gov/Government/ODOM-Appendix-D-dataMontgomery-Inventory-for-FY20/3jag-en2c/data</a>

Department	Dataset Name	Description
Board of	BOE-EMS (Election	Polling Place and Poll Worker Management
Elections	Management System)	System
Board of	BOE-IVR	Interactive Voice Response System
Elections		
Board of	Data on provisional	Acceptance and rejection reasons for provisional
Elections	ballots.	ballots.
Board of	Election Judge training	Election Judge training class information
Elections	classes	
Board of	Election Technical	Election Technical Support Volunteer
Elections	Support Volunteer	Registration System (ETSVRS)
	Registration System (ETSVRS)	
Board of	Electrak	Candidate filing information from state system
Elections		, ,
Board of	General Ballot Question	General Election Ballot Question for Early
Elections	Early Voting, Election	Voting, Election Day and Absentee Results
	Day and Absentee	
	Results	
Board of	General Ballot Question	Ballot Question Results by Precinct
Elections	Results by Precinct	
Board of	General Election Early	This file contains complete election results as
Elections	Voting, Election Day and	certified, including early voting and absentee
	Absentee Results	votes as well as Election Day.
Board of	General Election Results	General Election Results by Precinct
Elections	by Precinct	
Board of	Information about	Information about Election Judges such as
Elections	Election Judges	demographic information, number assigned and
		languages spoken.
Board of	Precinct Voter Counts	Precinct Voter Counts
Elections		
Board of	Street address file from	Street address file maintained for polling place
Elections	MDVOTERS	lookup purposes
Board of	Voter Registration Data	Data from state MDVOTERS system
Elections		
Board of	Voter registration	Voter registration transaction data as generated
Elections	transaction data	from MDVOTERS Monthly Statistical Reports

		,
Board of Elections	Voting equipment and materials inventory	Voting equipment and materials data
Community Engagement Cluster	Bethesda-Chevy Chase Regional Services Center -Annual Report	Annual Reports
Community Engagement Cluster	Bethesda-Chevy Chase Regional Services Center\xa0-Calendar of events	Calendar of Events
Community Engagement Cluster	Commission for Women	Calendar of Events
Community Engagement Cluster	Commission for Women	Status of Women in Montgomery
Community Engagement Cluster	Commission for Women	Report on Single Mothers and Poverty
Community Engagement Cluster	Commission for Women Annual Report of Womens Legislative Briefing	CFW Annual Report
Community Engagement Cluster	East County Regional Service Center	Eastern Montgomery Region Map
Community Engagement Cluster	East County Regional Service Center	ECCAB Reports
Community Engagement Cluster	MidCounty Regional Center	Advisory Boards and Committees
Community Engagement Cluster	Office of Community Partnerships	Gilchrist Center\s Locations, Hours of Operation, Programs and Services.
Community Engagement Cluster	Office of Community Partnerships	Volunteer Center - Registered Agencies
Community Engagement Cluster	Sidney Kramer UpCounty Regional Services Center	Upcounty Citizens Advisory Boards FY2013 Annual Report
Community Engagement Cluster	Silver Spring Regional Center	Citizen Advisory Board Annual Report
Community Use of Public Facilities	Childcare	List of childcare providers in schools for including contact information
Community Use of Public Facilities	Cultural Schools	List of Cultural schools using public facilities including contact information
Community Use of Public Facilities	Religious Group List	List of religious groups using public facilities including group contact information
Consumer Protection	Civil Citation Tracking	Excel spreadsheet tracking outcome of OCP issued citations.

Consumer	Commission on	Decision summaries of Commission on Common
Protection	Common Ownership	Ownership Communities (CCOC) cases.
	Communities (CCOC)	(
	Decisions	
Consumer	Consumer Complaint	Database for consumer complaints, includes
Protection	Database	complainant information, merchant information,
		case identifiers, etc. All consumer complaints
		are captured here. Also contains complaints for
		common ownership communities, and mediation
		stand-alone cases.
Consumer	Information Data	Intranet based system to capture all telephone,
Protection		walk-in, email inquiries to OCP. Includes caller
		name and contact information, reason for the
		contact and description.
Consumer	OCP Volunteer Depot	Database used to record volunteer\s personal
Protection	·	information, assignments, office information,
		skills, emergency contacts, and volunteer hours
Consumer	Patient Advocacy	Database maintained for EMS Transport
Protection	Database	Insurance Reimbursement Patient Advocate
		program. Contains HIPAA sensitive inquiries
		regarding the program.
Consumer	Settlement Agreements	OCP settlements agreements, primarily in paper
Protection		form.
Correction	Alcohol class schedule	This calendar of classes is published on the
and		DOCR web site and can published on the
Rehabilitation		dataMontgomery web site
Correction	Alternate Community	The names and number of hours that are given
and	Services (ACS) data	to community service organizations under the
Rehabilitation		ACS program can be published
Correction	Diversion programming	The Pre-Trial Unit provides diversion
and		programming and this data will be provided as
Rehabilitation		part of the Average daily population data set.
Correction	In Custody Search	web based search by name for "in custody"
and		
Rehabilitation		
Correction	Inmate programming	This data is tracked manually until the
and		implementation of a JMS for the department. It
Rehabilitation		would be difficult to collect for publication
Correction	Inmate visiting	Inmate visiting hours and rules are published on
and	hours/numbers of visitors	the DOCR web site and this data could be linked
Rehabilitation		to the dataMontgomery web site. Number of
		visitors and any visitor detail information is
		sensitive information and is a security risk to
0	NA da la	publish for public view
Correction	Monthly jail inspection	The department uses an automated system to
and	data	perform shift inspections - 3 shifts per a 24-
Rehabilitation		hourly period and a shift report is recreated. this
		is internal data that would be a security violation
Cours of:	Ni yeek ou of maio a more	to publish for public view
Correction	Number of prisoners	This is HIPPA sensitive data that is used by the
and Rehabilitation	experiencing mental	departments medical staff and HHS partners
r Repartitation	health issues	

	T	
Correction	Number PREA	PREA is the Prison Rape Elimination Act and
and	allegations and number	data that is tracked under this Act is sensitive to
Rehabilitation	of PREA substantiated cases	public viewing
Correction	Recidivism data	This data has not been fully vetted within the
and		department so it is not ready for public
Rehabilitation		publication
Correction	Volunteer opportunities	Volunteer information is published on the DOCR
and		web site. It describes the process to volunteer.
Rehabilitation		Specific volunteer jobs are not listed since this is
		very fluid information and is not set up like job
		opportunities.
Correction	Yearly Average Length	The department implemented a new criminal
and	of Stay	justice case management system (CJCMS) to
Rehabilitation	of Glay	replace the functions that the mainframe CJIS
Renabilitation		provided and the yearly average length of stay
		data is currently being reviewed in the new
		, ,
Country	Coop status for ones and	system.
County Attorney	Case status for open and closed cases	List case status by date, type and departments
County	Child and Adult Services	Status and caseloads of Child and Adult
Attorney	caseloads	Protective services
County	Debt Collection monthly	Collection revenue for last 3 fiscal years
Attorney	report	,
County	Workers Compensation	Monthly hearings comparison
Attorney	monthly hearings	memany meanings companies.
County	Boards, Committees and	Appointments made to Boards, Committees,
Executives	Commissions	and Commissions (BCCs) by the County
Office		Executive, with confirmation by the County
		Council.
County	County Executive	This dataset includes a list of written and
Executives	Correspondence	electronic correspondence received by the
Office	'	County Executive from external sources since
		2006.
County	County Executive Event	Requests for CE participation in events
Executives	Requests	
Office		
County	CountyStat Follow-up	CountyStat Follow-up Items for Departments
Executives	Items for Departments	
Office	·	
County	Disruptive Behavior	This dataset includes an annual list of Disruptive
Executives	Orders	Behaviors Orders (person engaging in prohibited
Office		conduct in a public facility).
County	Executive Regulations	This dataset includes a list of all Executive
Executives		Regulations
Office		
County	Innovation Programs	Status of innovation projects
Executives		The state of the s
Office		
County	Internal Audit	Implementation status of internal audit
Executives	Recommendations	recommendations for improving internal controls
Office	1.CCOITINGINGING	and programmatic operations
	Alort Montgomony Alort	A listing of email and text notifications sent out
Emergency	Alert Montgomery Alert	_
Management	History	through the Alert Montgomery system

& Homeland		
Security Emergency Management & Homeland Security	Hazardous Materials Use Permit Chemical Type and Quantity	This dataset is a listing of hazardous use material permit holders, the types of chemicals they have, and the quantities.
Employee Retirement Plans	Deferred Compensation Plan (DCP) Return	Deferred Compensation Plan (DCP) Return
Employee Retirement Plans	Employees Retirement System (ERS) Annuities	Employees Retirement System (ERS) Annuities
Employee Retirement Plans	Employees Retirement System (ERS) contributions	Employees Retirement System (ERS) contributions
Employee Retirement Plans	Employees Retirement System (ERS) expenses	Employees Retirement System (ERS) expenses
Employee Retirement Plans	ERS Return	ERS Return
Employee Retirement Plans	Retirees	Number of Retirees
Employee Retirement Plans	Retirement Savings Plan (RSP) participants	Retirement Savings Plan (RSP) participants
Employee Retirement Plans	Retirement Savings Plan (RSP) Return	Retirement Savings Plan (RSP) Return
Environmental Protection	Annual Business Waste Reduction and Recycling Report; and Annual Multi-Family Waste Reduction and Recycling Report	All multi-family properties and a subgroup of non- residential properties report annually information on their waste reduction, recycling and refuse activities and infrastructure. Information is used to assess recycling achievement and opportunities. Data is not available in a useful form.
Environmental Protection	CEM Emissions	Continuous emissions data from the Dickerson waste-to-energy plant
Environmental Protection	Dickerson Weather Station	Weather data from Dickerson
Environmental Protection	GIS Contour data	Flood plain measurements
Environmental Protection	High hazard dam data	monitors water level at the emergency dams every 5 minutes
Environmental Protection	Location of Solid Waste Facilities	Name and address of each Solid Waste facility
Environmental Protection	Recycling Public Outreach and Education Calendar and Events	This program provides outreach and education on recycling-related topics: waste reduction; reuse; recycling; grasscycling; composting; buying recycled; etc. This outreach/education may occur at events in the community.

Environmental	Schedule of Solid Waste	Schedule of breakdown of Solid Waste Charges
Protection	Charges	sent to Treasury so they know how to input the
		codes in the MUNIS system.
Environmental	Solid Waste Residential	Recycling and trash collection days by
Protection	Collection Day lookup	geographic area (up-county would only show
F	T 5	recycling)
Environmental	Tonnage Revenue	The tonnage/revenue reconciliation verifies the
Protection	Reconciliation	proper recording of tons and revenue between
		the Transfer Station software system (Paradigm)
		and the Montgomery County general ledger (Oracle) by month and year-to-date.
Environmental	Transfer Station	Weights and load counts of different types of
Protection	Scalehouse Data	inbound and outbound waste and recycled
1 Totoction	Coalchouse Bata	commodities that cross the truck scales at the
		Shady Grove Processing Facility and Transfer
		Station and the Recycling Center
Ethics	Outside Employment	Displays all outside employment approvals
Commission	approvals for	obtained by County police officers
	Montgomery County	
	Police	
Finance	Bonds Issues	Bonds Issues
Finance	Business Innovation	List of companies in the incubator network
	Network Tenants	
Finance	Economic Development	Economic Development Fund Awards
	Fund Awards	
Finance	Life Sciences Impact	Grants provide financial assistance to life
	Grant	sciences employers to retain jobs and stimulate
Finance	Montorphia Brogram	the organic growth of the life sciences industry.
	Mentorship Program Participants	Mentorship program for new, small businesses
Finance	Near Miss App	Data that include near-miss accident information
<b>_</b> .		submitted anonymously by citizens.
Finance	Payment collected by	Payment collected by property tax bill
Finance	property tax bill	Diek Management Convol Injury Date
Finance	Risk Management	Risk Management Corvel Injury Data
Finance	Corvel Injury Data Risk Management	Risk Management Volunteer Registration
I mance	Volunteer Registration	System
	System	Oystom
Finance	Take Home Vehicles	Take Home Vehicles that County employees use
Finance	Volunteer Registration	Volunteer Registration System Dataset for most
	Tolamon regionation	volunteers doing work for the county
Fire & Rescue	Apparatus Fuel Usage	data on the usage of fuel by the departments fire
Services		apparatus
Fire & Rescue	Apparatus Location at	a map of the County with each fire station
Services	Fire Stations	including what apparatus is at each station
Fire & Rescue	Child Car Seat Program	data on car seat program numbers to include #
Services		of car seats installed, vouchers given, personnel
		hours
Fire & Rescue	Code Compliance &	Information on code compliance inspections,
Services	Inspections	types of buildings, hours

Fire & Rescue	Community Emergency	data on Community Emergency Response
Services	Response Training	Training (CERT) program, number of persons
	(CERT)	trained, etc.
Fire & Rescue	Community Outreach	information regarding personnel interaction with
Services	-	homeowners regarding smoke detectors,
		batteries,
Fire & Rescue	Emergency Medical	Rates and methods for EMS transport fee
Services	Services (EMS)	collection
	Transportation Fee	
Fire & Rescue	SCBA Fit Test	information regarding who has completed a fit
Services		test for SCBA usage. Every firefighter must
		complete the test. it also determines the size
		mask each person wears.
Fire & Rescue	Training Academy	a spreadsheet indicating classes offered by the
Services	Classes	PSTA, delineating costs and hours
Fire & Rescue	Volunteer Participation	Data on the hours volunteer members ride and
Services	F 399	train
General	Facilities - Generators	Facilities with generators
Services	E TIME BALL	
General	Facilities - Maintenance	Facility maintenance cost
Services	Cost	Description of the second seco
General	Facilities - Property	Property management areas and assigned
Services	Managers and Areas	managers
General	Facilities - Work Order	Number of issued work orders by trade type
Services	by Trade Facilities - Work Order	Number of issued work orders per facility
General Services		Number of issued work orders per facility
General	Summary Facilities - Work Orders	Facilities work order Status
Services	racilities - Work Orders	Facilities work order Status
General	Facility Inventory	Listing of County maintained facilities
Services	l acility inventory	Listing of County maintained facilities
General	Fleet - Estimated	Greenhouse Gas (GHG) emissions (derived
Services	Greenhouse Gas	based on fuel consumption)
00111000	Emissions	
General	Fleet - Telematic	Electronic vehicle usage data (summarized)
Services		_ ====================================
General	Fleet - Vehicle Class	Summary information (average age, total
Services	Annual (Fiscal Year)	quantity, miles driven, fuel consumption, etc.) by
	Summary	vehicle class
General	Leases	County lease listing - including both County as
Services		the tenant or as the landlord
General	Printing/Copying Paper	Paper Usage from Ricoh Multi-Function Printers
Services	Usage	
General	Property Inventory	County owned properties and associated real
Services	•	estate expenditures/costs
General	Record Management	Number of records in record management
Services	Inventory	system by Department
Health &	ACA Health Insurance	Locations, hours of operation for enrolling in
Human	Enrollment Sites	health insurance under Affordable Care Act
Services		
Health &	Behavioral Health	Dataset and map of behavioral health service
Human	Service Providers	providers
Services		

1110-0	Diath Observationistics	Linds about the design of the late of the
Health &	Birth Characteristics	birth characteristics by age, race, ethnicity,
Human	FY16	education, prenatal care and birth outcomes
Services		
Health &	Child Care	Licensed Child Care Centers
Human		
Services		
Health &	Community Health	Leading causes of death by age, race, ethnicity
Human	Indicator Data	etc.
Services		
Health &	Crude Adjusted Mortality	Crude Adjusted Mortality Rates
Human	Rates	
Services		
Health &	DHHS Locations	DHHS service facilities and hours
Human		
Services		
Health &	Licensed Pool	Licensed swimming pools include public pools,
Human	Inspections	spas, beaches, and spray attractions intended
Services	mopositions	for recreational and therapeutic use. Does not
COLVIOCO		include private pools at a single-family residence.
Health &	Maryland Youth Risk	Results from the US Centers for Disease control
Human	Behavior Survey	and Prevention/Maryland department of Health
Services	Deliaviol Survey	and Mental Hygiene Biennial Survey on health
Services		status and risk behaviors among in-school
1114- 0	Madical Assistance	adolescents in middle and high schools
Health &	Medical Assistance	Historical average caseloads
Human	Casseloads	
Services		
Health &	Montgomery County	A public dataset and map of all behavioral health
Human	Behavioral Health	service providers in Montgomery County
Services	Service Providers	
Health &	Montgomery County	Public dataset and map of Montgomery County
Human	Food Assistance	Food Assistance Providers with layer of Rideon
Services	Providers	bus stops
Health &	Respite Care Services	data submitted would show the number of
Human		unduplicated people served on a quarterly basis
Services		
Health &	Service Fees	Fees for various DHHS program services
Human		
Services		
Health &	Temporary Cash	Historical average caseloads
Human	Assistance Caseloads	-
Services		
Housing &	Rent Rate Survey	Annual rent rate survey (and past surveys)
Community	1	
Affairs		
Human	Direct Bill	Addresses of employees/former employees who
Resources	Employees/Former	are direct billed for group health benefits.
	Employees Addresses	and an action of the state of t
Human	Direct Bill Retirees	Addresses of retirees who are billed directly for
Resources	Addresses	group health benefits
Human	EEO-1 Report	Demographics by EEO categories, including
Resources	LEO-1 Report	MLS
1763001063		IVILO

Human	Employees with	List of employees, with select demographic
Resources	Temporary Promotions	descriptors, who are in temporary promotion
		status
Human	Essential Employees List	Master list of all essential employees in the
Resources		County
Human	FMLA Requests by	FMLA requests by reason: family/self/domestic
Resources	Request Type	partner
Human	Grievances Resolved	Total number of grievances and those resolved
Resources	Before Reaching a Third-	before reaching a third-party neutral
	Party Neutral	a second reasoning a simulation of the second
Human	Health Benefits -	Measures annual percentage change in health
Resources	Healthcare Trend History	care claims costs and compares to industry
1100001000	Troumbare from thosely	standard - Kaiser Trend Survey
Human	Health Insurance Team -	Details number of customer care contacts, by
Resources	Customer Care Contacts	inquiry type.
Human	Hiring Preference Report	Number of vacancies, # of applicants/employees
Resources	Thing i reference report	claiming hiring preference and the rating of those
resources		employees/applicants
Human	Interpreter Tracking	Multilingual use in the County, who speaks what
Resources	Database	,
		language
Human	Job	Provides data on applications for County
Resources	Applicant/iRecruit/Recrui	positions, including limited demographic
	tment Manager	information. Also includes customer service
	Customer Service	survey results.
	Survey	
Human	Job Classification Report	Inventory of most position classifications
Resources	(Table IV)	available in the County
Human	Labor/Employee	Types of Labor Relations Claims
Resources	Relations Actions	
Human	List of Disabled Police	Group Health - list of disabled police officers
Resources	Officers	
Human	List of Domestic Partners	Group Health - list of domestic partners with
Resources	with Health Coverage	health coverage
Human	List of Domestic Partners	Group Health - list of domestic partners with
Resources	with Vision Insurance	vision insurance
Human	List of Work Hours by	List of hours worked by fiscal year by bargaining
Resources	Bargaining Unit	unit
Human	Local Government	Data compiled for County\s annual submission to
Resources	Personnel Association	LGPA, includes demographics, salary, hours,
	(LGPA) Report	years to reach maximum salary, etc.
Human	Lump Sum Award	Tracking report on all lump sum awards made to
Resources	Report	County employees
Human	Maryland Association of	Compilation of data, including job title, grade,
Resources	Counties (MACo) Report	min/max salary, number of employees in a
	, , , , ,	class, average base salary
Human	MLS Hiring Report	Demographics on new MLS hires.
Resources		
Human	New Hire Report	Demographic report of new County employees.
Resources	The state of the s	= 12g.s.p
Human	Non-Competitive Hiring	Master list of number of Disability Employment
Resources	List	Initiatives, Non-Competitive Hiring Process Hires
Human	OMS/FROMS Drug Test	Drug testing by precipitating event/reason
Resources	Reason	Drug tosting by precipitating eventreason
1769001669	11503011	

Human	OMS/FROMS Visit	Tracks visits to OMS/FROMS by reason for
Resources	Types	contact
Human	Performance	Performance rating cycles, ratings (MLS, union,
Resources	Management Reports	non-represented), with select demographic
		descriptors
Human	Position Transactions	Database of position transactions, with position
Resources	Report	detail. Should also include detail on when the
	·	transaction was received and approved/denied
		by OMB and OHR
Human	Prudential Subscriber	FOP members with basic and optional Prudential
Resources	List - FOP	life insurance coverage
Human	Report of Disabled	Report of disabled dependents
Resources	Dependents	
Human	Retirees	County retiree information
Resources		
Human	Retirement Code Audit	Inventory of retirement plan enrollment
Resources	Report	
Human	RIF Tracking Reports	Tracks positions abolished and employees
Resources		affected by Reduction in Force (RIF) during a
		budget cycle.
Human	Separation and	Report of number of County separations by
Resources	Termination Report	reason.
Human	Sick Leave Balance	Sick Leave Balance Report
Resources	Report	
Human	Sick Leave Use by Union	List of sick leaved used by bargaining unit
Resources	0	
Human	State/County Employee	
Resources	List	
Human	Stress Management	Inventory of stress management team activity
Resources	Team Activity and	and incidents
Human	Incidents Supervisor Positions	List of all positions, including demographic
Resources	Supervisor Positions	descriptors, with names of supervisees
Human	Total number of Long	Active employees with LTD 1 and LTD 2
Resources	Term Disability LTD 1	coverage
Resources	and LTD 2 Subscribers	Coverage
Human	Training Inventory and	Total number of employees and percentage of
Resources	Satisfaction Survey	those employees who find the training helpful to
110000.000		their jobs
Human	Training Tracking	Documentation of required and optional training
Resources	Database	completed by employee.
Human	Wage Equity	Master list of demographic descriptions,
Resources		including measures of years of relevant
		experience in current position
Human Rights	Complaints received	Human Rights Complaints received
Human Rights	Customer satisfaction	Customer Satisfaction Survey of the Human
	survey	Rights Commission
Human Rights	Reports to State and	HRC reports for the state or federal government.
	Federal Governments	
Intergovernme	Bill positions and	Bill positions with links to written statements
ntal Relations	statements	·
Intergovernme	State Capital Projects	State capital projects in Montgomery County
ntal Relations		

Intergovernme ntal Relations	State Operating Aid	State aid to Montgomery County
Legislative Branch	Board of Appeals Hearing Agenda	Board of Appeals Hearing Agenda
Legislative	Board of Appeals	Board of Appeals Opinions
Branch	Opinions	Board of Appoals opinions
Legislative	Board of Appeals Work	Board of Appeals Work Session Agenda
Branch	Session Agenda	
Legislative	Board of Appeals Work	Board of Appeals Work Session Minutes
Branch	Session Minutes	
Legislative	Code of Montgomery	Legislation adopted by the Montgomery County
Branch	County Regulations	Council
Legislative	County Council County	County Attorney Opinions and Advice of Counsel
Branch	Attorney Opinions and	
	Advice of Counsel	
Legislative	County Council	Council Agendas
Branch	Montgomery County Council Agendas	
Legislative	County Council	Supplemental and Special Appropriations to
Branch	Operating and Capital	Operating and Capital Budget Approved by
	Budget Supplemental	Council Resolution
	and Special	
Legislative	Appropriations  Merit System Protection	Merit System Protection Board Annual Reports
Branch	Board Annual Reports	Ment System Frotection Board Annual Reports
Legislative	Montgomery County	The Charter defines the duties, power, rules,
Branch	Council Code	procedures, structure of local county
		government, and the rights of voters / citizens.
		The dataset is the index of code.
Legislative	Montgomery County	Council Committee Agendas
Branch	Council Committee Agendas	
Legislative	Montgomery County	Includes Councilmember and County Council
Branch	Council Contact	Staff address; email; telephone; fax; web;
	Information	Committee Assignment and party
Legislative	Montgomery County	Council Packet/Memos
Branch	Council Packets/Memos	
	for Council and	
Logialotica	Committee	Dublic Testimony is an affective way to be in
Legislative Branch	Montgomery County Council Public	Public Testimony is an effective way to help
ומווטו	Testimony	legislators understand how an issue, policy or situation affects people across the state,
	Toournorry	presents difficulties or addresses needs. Public
		testimony also gives you the opportunity to show
		your support for what is being considered by the
		legislature. This dataset contains written public
		testimony received to the Council.
Legislative	Montgomery County	Montgomery County Office of the Inspector
Branch	Office of the Inspector	General Annual Reports
	General Annual Reports	

Legislative Branch	Montgomery County Office of the Inspector	Montgomery County Office of the Inspector General Reports
Diamon.	General Reports	
Legislative Branch	Montgomery County Zoning Ordinance	A Zoning Ordinance is a lengthy document that describes not only the acceptable use for specified areas of land, but also the procedures for handling infractions (including any penalties), granting variances and hearing appeals.
Legislative Branch	Office of the Inspector General - Manual for Audits and Investigations	Office of the Inspector General - Manual for Audits and Investigations
Legislative Branch	Office of the Inspector General - Office Policy Manual	Office of the Inspector General - Office Policy Manual
Legislative Branch	Office of Zoning and Hearing Administration Zoning Cases and Reports	Office of Zoning and Hearing Administration Zoning Cases and Reports
Legislative Branch	OLO Reports	OLO Reports
Legislative Branch	Z &OH Accessory Apartments Opinions and Decisions	Z &OH Accessory Apartments Opinions and Decisions
Legislative Branch	Z &OH Applications and Hearing Notices	Z &OH Applications and Hearing Notices
Legislative Branch	Z &OH Hearing Examiner Reports for Special Exception and Condition Use Cases and Reports	Z &OH Hearing Examiner Reports for Special Exception and Condition Use Cases and Reports
Legislative Branch	Z &OH Other Cases referred by Agencies of the County Decisions	Z &OH Other Cases referred by Agencies of the County Decisions
Legislative Branch	Z &OH Other Cases referred by Agencies of the County Transcripts	Z &OH Other Cases referred by Agencies of the County Transcripts
Legislative Branch	Z &OH Special Exception and Condition Use Cases Transcripts	Z &OH Special Exception and Condition Use Cases Transcripts
Legislative Branch	Z &OH Zoning Case Transcripts	Z &OH Zoning Case Transcripts
Legislative Branch	Z &OH Zoning Council Actions	Z &OH Zoning Council Actions
Liquor Control	Inventory Breakages / Waste	A log of inventory breakages or waste
Liquor Control	Inventory Cases Sold (609 Report)	Lists Cases sold by last 13 months for each item
Liquor Control	Product Licensee Purchases	Purchases in case units of items by licensee
Management & Budget	Internal Department Content Management System	OMB Internal Content Management System
Permitting Services	Code Modifications	During plan review, requests for modifications (exceptions) to the building code.

Permitting Services	Construction Debris Reclamation Facility	License to operate a Construction Debris Reclamation Facility in Montgomery County
D 303	License	
Permitting Services	Customer Management System	Automated log of customers served at DPS offices. Used to track and route customers to proper work queues.
Permitting Services	Document imaging	Contains electronic images and identifying information for paper documents that DPS scans and converts to electronic format
Permitting Services	Environmental Health Survey	Dataset to track effort performed in support of HHS.
Permitting Services	ePlans	Construction and land development plan drawings in electronic format for plans currently being reviewed.
Permitting Services	Fence Permits	Permits issued for the construction of fences
Permitting Services	Floodplain status request	Floodplain information requests processed to determine if a planned building or grading activity is within a 100-year floodplain
Permitting Services	Historical Area Work Permits	Permits issued for construction affecting historic homes
Permitting Services	Limited Duration Sign Installer License	License required to install a non-permanent sign that is either displayed on private property for more than 30 days, or within the public right-ofway on weekends only or for a 14-day period.
Permitting Services	Limited Duration Sign Permits	A limited duration sign permit is required for a non-permanent sign that is either displayed on private property for more than 30 days, or within the public right-of-way on weekends only or for a 14-day period.
Permitting Services	Non-conforming Use Certificate	Certificates issued for approval of a land use which existed prior to the establishment of zoning in a geographic area, or a change in zoning which makes the use no longer in compliance with the Zoning Ordinance
Permitting Services	Parking Standards Waiver	Dataset to track requests for waivers of parking requirements
Permitting Services	Record Plat	Dataset to track DPS processing of record plats
Permitting Services	Retaining Wall Permits	Permits issued for the construction of retaining walls
Permitting Services	Sediment Control Permits	Permits issued to prevent sediment from leaving a construction site during construction activity
Permitting Services	Sewage Disposal Permits	Permits issued to ensure that any septic system installed in the County meets all current County and State standards
Permitting Services	Sewage Sludge Utilization Licenses	Licenses issued to any person or company engaged in the business of cleaning and emptying septic tanks, holding tanks, privies or other sewage disposal facilities
Permitting Services	Sign Installer License	A Sign Installer License is a license issued by the Department of Permitting Services (DPS) jointly to a business and a person employed by the business that has completed training and

	1	
		passed an examination on the current sign regulations.
Permitting Services	Sign variance	A sign variance is required when a proposed sign does not conform to the requirements of the Montgomery County Zoning Ordinance pertaining to the size of the sign or its location.
Permitting Services	Soils Testing Process	Percolation testing is the process of soils evaluation including establishment of infiltration rates for soils that make up an area intended for the installation of an initial septic system and replacement septic systems.
Permitting Services	Special Exception	Dataset to track DPS business processes related to Special Exceptions approved by the Board of Appeals
Permitting Services	Well & Septic paper files	Well and septic system applications, drawings, permits, notes, etc. for properties with well and/or septic systems.
Police Department	CAD Response metrics	Calls received, dispatched, response times
Police Department	Crime Summary reports	monthly breakdown of crime #s by district and CBD
Police Department	Juvenile Crime Data	Juvenile Statistical Information
Police Department	Pepcos Right-of-way complaints/incidents	Calls/Complaints that MCPD has received concerning illegal trespass, suspicious and/or dangerous activities in the Pepco right-of-way between Westlake Drive in West Bethesda and Piney Meetinghouse Road in Potomac during the past 5 years
Police Department	Red light and speed cameras	Location and certification data
Procurement	MFD Contracts & Funds Encumbered	Active contracts for Minority, Female, and Disabled (MFD) owned business and funds encumbered
Public Information Office	County Website Analytics	County Website Analytics
Public Information Office	eSubscription Analytics	GovDelivery (County newsletter development tool) usage
Public Information Office	Social Media Analytics	Facebook
Public Libraries	All Children Excel STEM program attendance	Value of annual number of attendants at a Science, Technology, Engineering and Math skills building program at MCPL
Public Libraries	All Children Excel STEM programs	Annual value for the total number of Science, Technology, Engineering and Math programs hosted by MCPL.
Public Libraries	All other All Children Excel Program Attendance	Value is the annual count of all childrens program attendance that is not included in Early Literacy or STEM programming
Public Libraries	Articles downloaded from a database	Value is total number of articles downloaded from MCPL databases

Public	Books, audiobooks,	Value is the total number of physical items
Libraries	DVD, playaways, CDs and magazines	checked out by MCPL customers in the fiscal year
	borrowed	year
Public	Branch Scheduled hours	Scheduled opening and closing times by day of
Libraries	of operation	the week for each branch
Public	Circulation of Juvenile	Value is total number of physical and electronic
Libraries	Material	material downloaded that support All Children
		Excel
Public	e-books and e-	Value is the annual circulation of e-books and e-
Libraries	audiobooks downloaded	audiobooks by MCPL customers
Public	Hours of meeting room	Value is the total number of meeting room hours
Libraries	use	booked by fiscal year
Public	In person questions	Value is number of questions answered by
Libraries	answered	branch staff during a fiscal year
Public	Items borrowed through	Value is number of items That customers put on
Libraries	holds system	hold, or had transferred to their home branch
Public Libraries	Items borrowed through	Value is total number of items borrowed for
Public	interlibrary loan Logins to WIFI	customers through the state network
Libraries	Logins to wiri	Value is the total number of WIFI sessions customers initiated
Public	Materials Circulation	
Libraries	Waterials Circulation	Circulation of library materials by the entire
Public	Now library gord	system, by month
Libraries	New library card registrations	Value is the total number of new library cards issued in fiscal year
Public	Number of items used	Value is number of items used by customers in
Libraries	Number of items used	our branches
Public	Number of other All	Value is the annual number of programs for
Libraries	Children Excel programs	children that are not Early Literacy or Science
Libraries	Official Exect programs	Technology Engineering Math based
Public	One-hour instruction in	Value is the total number of one-hour sessions
Libraries	basic literacy, ESL, or	for instruction in basic literacy, ESL, or English
Librarioo	English for daily use	for daily use in fiscal year.
Public	Pages printed or copied	Value is the total number of pages printed or
Libraries	by customers	copied by MCPL customers in a fiscal year
Public	Program Attendance for	Value is total attendance at programs not
Libraries	"all ages" and Adult	accounted for by ACE, teen, or senior programs
	Programs	
Public	Questions via website,	Value is the total number of information
Libraries	email, chat, social media	questions answered by staff via web, social
	or letters answered	media or letter
Public	Senior program	Value is annual attendance at all programs
Libraries	attendance	geared towards seniors
Public	Senior Smartrip or	Value is the total number of discounted Senior
Libraries	senior/disabled Metrorail	Smartrip or senior/disabled Metrorail passes sold
	passes sold	in Fiscal year
Public	Sessions on our	Value is total number of sessions for all MCPL
Libraries	computers	branches during the fiscal year
Public	Songs downloaded	Number of songs downloaded to personal
Libraries		devices by MCPL customers
Public	Summer reading	Value is total number of books recorded as read
Libraries	program (SRP) books	in SRP database in a given summer
	read	

Public	Summer reading	Value is total attendance at SRP programs
Libraries	program (SRP) program	during the summer
	attendance	3
Public	Summer reading	Value is total number of SRP programs held
Libraries	program (SRP)	during summer
	programs held	3
Public	Summer reading	Value is total number of signups for baby,
Libraries	program (SRP)	children and teen Summer Reading Program.
	registration	
Public	Teen Program	Value of the total number of people who
Libraries	Attendance	attended programs geared towards teens and
		young adults
Public	Total children library	Value is total number of valid library cards for
Libraries	cards registration	children ages 13 or under
Public	Total Hours of Room	Value is total number of hours that MCPL rooms
Libraries	Bookings	were booked in the fiscal year
Public	Total Program	Annual, system level totals for all programs held
Libraries	Attendance	by MCPL
Public	Total Public Service	Total hours open per month for whole system
Libraries	Hours	
Public	Total questions	Value is the total number of reference questions
Libraries	answered	answered in person and virtually
Public	Total use of electronic	Value is total annual website visits, database
Libraries	and office resources	downloads, Wi-Fi use, computer sessions, AWE
		Early Literacy Workstations.
Public	Total use of library	Value is the total annual count of all MCPL
Libraries	materials	materials, including in-house use, Interlibrary
		loan, holds, e-materials and song downloads,
		and materials checked out
Public	Use of Children-specific	Value is total number of sessions in one of
Libraries	databases	MCPL children specific databases
Public	Visits by schools and	Value is total number of visits to the library by
Libraries	day care centers to	outside educational groups in fiscal year
	branches	
Public	Visits to branches	Value is total number of people coming into all
Libraries	110000000000000000000000000000000000000	MCPL branches in fiscal year
Public	Visits to MCPL ACE and	Value is total number of visits to landing page for
Libraries	MCPL Kids Sites	staff curated resources to help All Children Excel
Public	Visits to our website	Value is total number of visits to MCPL website
Libraries		in a fiscal year
Public	Volunteer hours	Value is total number of volunteer hours
Libraries	110/ 1 2/ 2 2/	contributed to MCPL in fiscal year
Public	Website visits	Number of visits to MCPL website by month.
Libraries	AD leaves to see of	
Technology	AD Inventory of users,	Inventory of number of users, computers, email
Services	computers, email	accounts
Tookastseri	accounts  Deployment Demain	Inventory of MACuesta MAILLE Sta MAILLE Sta
Technology	Deployment Domain	Inventory of VMGuests/VMHosts (VM= Virtual
Services	Inventory	Machine)
Technology	DHI inventory of	DHI inventory of Enterprise Databases
Services	Enterprise Databases	Incompany of Emply and accounts
Technology	Email Inventory	Inventory of Email accounts
Services		

<del>-</del>	111 (1) 84	
Technology	Identity Management	Inventory of Identity Management Objects
Services	Inventory of objects and	
Ta alama la su :	applications using IM	Inventory of Applications weight Entermise CM
Technology	Inventory of Applications	Inventory of Applications using Enterprise CM
Services	using Enterprise CM	Service
Technology	Support Inventory of CIO Review	Inventory of CIO Review Requests
Services	Requests	Inventory of CiO Review Requests
Technology	Inventory of Content	Inventory of Content Management Users
Services	Management Users	Inventory of Content Management Osers
Technology	Inventory of Created	Inventory of Created ADT Applications
Services	ADT Applications	The more of orealed 7121 Applications
Technology	Inventory of DCM	Inventory of DCM supplied mobile devices
Services	supplied mobile devices	inventory of Betti cupplied medic devices
Technology	Inventory of	Inventory of Departments using Enterprise File
Services	Departments using	Service
00.7.000	Enterprise File Service	66.7.66
Technology	Inventory of EHI	Inventory of EHI Applications
Services	Applications	тринальный
Technology	Inventory of Enterprise	Inventory of Enterprise Managed Public Safety
Services	Managed Public Safety	Servers
	Servers	
Technology	Inventory of Enterprise	Inventory of Enterprise Supported SAAS
Services	Supported SAAS	applications
	Applications	
Technology	Inventory of GIS	Inventory of GIS Applications
Services	Applications	
Technology	Inventory of IT Review	Inventory of IT Review Requests
Services	Requests	
Technology	Inventory of IVR	Inventory of IVR Applications
Services	Applications	
Technology	Inventory of MCCATS	Inventory of MCCATS (Montgomery County
Services	(Montgomery County	Consulting and Technical Services) Task Orders
	Consulting and	
	Technical Services) Task	
<del>-</del>	Orders	1
Technology	Inventory of Portal Sites	Inventory of Portal Sites
Services	Inventory of Dadia	Inventory of Dadio Fraguesias was day the
Technology	Inventory of Radio	Inventory of Radio Frequencies used by the
Services	Frequencies Inventory of Radio	County
Technology Services	Towers used by the	Inventory of Radio Towers used by the County
Services	<del>-</del>	
Technology	County Inventory of Records	Inventory of Records Applications
Technology Services	Applications	inventory of Necords Applications
Technology	Inventory of Servers	Inventory of Servers backed up by the data
Services	backed up by the data	center
Cervices	center	Conto
Technology	Inventory of Servers	Inventory of Servers Hosted in the datacenter
Services	Hosted in the datacenter	inventory or ocivers mosted in the datacenter
Technology	Inventory of telephones	Inventory of telephones and numbers
Services	inventory of telephones	inventory of tolophorios and numbers
COLVICES		

<b>T</b>		
Technology Services	Inventory of telephones lines/numbers	Inventory of telephones lines/numbers
		Inventory of Enterprise provided mobile
Technology Services	Mobile Application	Inventory of Enterprise provided mobile
	Inventory Number of Potential	applications
Technology Services	Negative Information	Number of Potential Negative Information Security Events Against the County
Services	Security Events Against	Security Events Against the County
	the County	
Technology	Patches	Inventory of supplied seat machine patches
Services	1 atorics	inventory of supplied seat machine pateries
Technology	Printer Support Inventory	Inventory of Printers supported on the Enterprise
Services	Trinter Support inventory	Print Server
Technology	Radio Inventory	Radio Inventory
Services	Tradio inventery	Tradio inventory
Technology	Seat Machine Inventory	Seat machine inventory by department; contains
Services		type of each machine, CPU speed, age, OS
		level, etc.
Technology	SharePoint sites	Inventory of SharePoint sites supported
Services	supported	
Technology	Trouble Tickets	IT Help Desk Tickets
Services		
Transportation	Adopt A Road	Program for keeping roadsides clean
Transportation	Adopt a Sponsor	This is part of Adopt a Road, a distinct subset
Transportation	Beautification Award	Beautification Award
Transportation	Beautification Grant	Beautification Grant
Transportation	Bus Routes/Schedules	Routes, schedules, fares
Transportation	Carpool Data	Data on carpooling from Commuter Services
Transportation	Data sharing with WSSC	Future roadways resurfacing project and
Transportation	Resurfacing and Utility	moratorium data
	Projects	moratoriam data
Transportation	DOT Correspondence	DOT log of contact with the public in the form of
	Log	email, letters and referrals from Council and the
		CEO\s office
Transportation	On-street sensor data	Monitoring on street parking space availability
Transportation	Planned Neighborhood	Planned Neighborhood Tree Pruning
•	Tree Pruning	
Transportation	Residential Sweeping	Residential Sweeping
Transportation	Safe Routes to School	Survey data
	Grant School Survey	
	Data	
Transportation	Schools Under the Safe	Grant program data
	Routes to School Grant	
	Program	
Transportation	Sidewalk/Concrete	Sidewalk/Concrete Schedule
	Schedule	
Transportation	Speed Data	DOT maintains a database for all roadway speed studies performed
Transportation	SRTS-Related Citations	Number of Citations Given by MCPD Around Safe Routes to School Grant Schools
Transportation	Storm Drain Marking	Mark storm drains to keep them from getting hit
	Program	

Transportation	Storm operations map	Provide county residents progress concerning
		summer and winter storm activity
Transportation	Traffic Count Data	DOT maintains a database for all intersections
		where traffic volume counts have been
		performed

## **Appendix E: Datasets Currently Unpublishable**

The table below identifies those datasets that are unpublishable or duplicate entries. Datasets are deemed unpublishable due to personal identifying information, private information such as HIPPA, medical and other factors. Sixty-one datasets have been identified as unpublishable or duplicate.

Department	Dataset Name	Description	Reason Code		
Consumer Protection	Civil Citation Tracking	Excel spreadsheet tracking outcome of OCP issued citations.	Contains Sensitive Data		
Consumer Protection	Patient Advocacy Database	Database maintained for EMS Transport Insurance Reimbursement Patient Advocate program. Contains HIPAA sensitive inquiries regarding the program.			
Correction and Rehabilitation	Alcohol class schedule	This calendar of classes is published on the DOCR web site and can published on the dataMontgomery web site	Unpublishable format		
Correction and Rehabilitation	Alternate Community Services (ACS) data	The names and number of hours that are given to community service organizations under the ACS program can be published	Duplicate		
Correction and Rehabilitation	Diversion programming	The Pre-Trial Unit provides diversion programming and this data will be provided as part of the Average daily population data set.	Duplicate		
Correction and Rehabilitation	In Custody Search	web based search by name for "in custody"	Internal Use Only		
Correction and Rehabilitation	Inmate programming	This data is tracked manually until the implementation of a JMS for the department. It would be difficult to collect for publication	Unpublishable Format		
Correction and Rehabilitation	Inmate visiting hours/numbers of visitors	Inmate visiting hours and rules are published on the DOCR web site and this data could be linked to the dataMontgomery web site.  Number of visitors and any visitor detail information is sensitive information and is a security risk to publish for public view	Not automated		
Correction and Rehabilitation	Monthly jail inspection data	The department uses an automated system to perform shift inspections - 3 shifts per a 24-hourly period and a shift report is recreated. this is internal data that would be a security violation to publish for public view	Not automated		
Correction and Rehabilitation	Number of prisoners experiencing mental health issues	This is HIPPA sensitive data that is used by the departments medical staff and HHS partners	HIPPA and MPIA protection/ Contains Sensitive Data		

Correction and Rehabilitation	Number PREA allegations and number of PREA substantiated cases	PREA is the Prison Rape Elimination Act and data that is tracked under this Act is sensitive to public viewing	Contains Sensitive Data
Correction and Rehabilitation	Recidivism data	Recidivism data	Unpublishable format (Future Review Needed)
Correction and Rehabilitation	Volunteer opportunities	Volunteer information is published on the DOCR web site. It describes the process to volunteer. Specific volunteer jobs are not listed since this is very fluid information and is not set up like job opportunities. The volunteer coordinators contact information is on the web site and volunteers are encouraged to contact this staff person if they are interested in volunteering	Unpublishable format
Correction and Rehabilitation	Yearly Average Length of Stay	The department implemented a new criminal justice case management system (CJCMS) to replace the functions that the mainframe CJIS provided and the yearly average length of stay data is currently being reviewed in the new system. Once the data has been fully vetted it can be published on dataMontgomery.	Data Not Collected
County Attorney	Case status for open and closed cases	List case status by date, type and departments	Duplicate
County Attorney	Child and Adult Services caseloads	Status and caseloads of Child and Adult Protective services	Duplicate
County Attorney	Debt Collection monthly report	Collection revenue for last 3 fiscal years	Duplicate
County Attorney	Workers Compensation monthly hearings	Monthly hearings comparison	Duplicate
County Executives Office	Executive Regulations	This dataset includes a list of all Executive Regulations	Duplicate
Emergency Management & Homeland Security	Hazardous Materials Use Permit Chemical Type and Quantity	This dataset is a listing of hazardous use material permit holders, the types of chemicals they have, and the quantities.	Contains Sensitive Data
Environmental Protection	GIS Contour data	Flood plain measurements	Non-MCG Data
Fire & Rescue Services	SCBA Fit Test	information regarding who has completed a fit test for SCBA usage. Every firefighter must complete the test. it also	Data Not Collected

		determines the size mask each			
		person wears.			
General	Fleet - Telematic	Electronic vehicle usage data	Internal Use Only		
Services		(summarized)	,		
General	Printing/Copying	Paper Usage from Ricoh Multi-	Internal Use Only		
Services	Paper Usage	Function Printers			
General	Property	County owned properties and HIPPA and MPIA			
Services	Inventory	associated real estate	protection/ Contains		
	•	expenditures/costs	Sensitive Data		
Health & Human	ACA Health	Locations, hours of operation for	Contains Sensitive Data		
Services	Insurance	enrolling in health insurance under			
	Enrollment Sites	Affordable Care Act			
Health & Human	Child Care	Licensed Child Care Centers	Internal Use Only		
Services					
Health & Human	Community	Leading causes of death by age,	Duplicate		
Services	Health Indicator	race, ethnicity etc.			
	Data	Bullo : ( )	D :: .		
Health & Human	DHHS Locations	DHHS service facilities and hours	Duplicate		
Services	0	5 ( : DIIIIO	N (D III I (		
Health & Human	Service Fees	Fees for various DHHS program	Not Public Information		
Services	Direct Dill	Services	Not Dublic Information		
Human	Direct Bill	Addresses of employees/former	Not Public Information		
Resources	Employees/Form	employees who are direct billed for			
	er Employees Addresses	group health benefits.			
Human	Direct Bill	Addresses of retirees who are	Not Public Information		
Resources	Retirees		Not Public Information		
Resources	Addresses	billed directly for group health benefits			
Human	EEO-1 Report	Demographics by EEO categories,	Not Public Information		
Resources	LLO-1 Report	including MLS	Not Fublic Information		
Human	Job	Inventory of most position	Not Public Information		
Resources	Classification	classifications available in the	140t i dollo illiottiladori		
1100001000	Report (Table	County			
	IV)				
Human	List of Disabled	Group Health - list of disabled	Not Public Information		
Resources	Police Officers	police officers			
Human	List of Domestic	Group Health - list of domestic	Not Public Information		
Resources	Partners with	partners with health coverage			
	Health Coverage				
Human	List of Domestic	Group Health - list of domestic	Not Public information		
Resources	Partners with	partners with vision insurance			
	Vision Insurance				
Human	Performance	Performance rating cycles, ratings	Internal Use Only		
Resources	Management	(MLS, union, non-represented),	_		
	Reports	with select demographic			
		descriptors			
Human	Position	Database of position transactions,	Not Public information		
Resources	Transactions	with position detail. Should also			
	Report	include detail on when the			
		transaction was received and			
		approved/denied by OMB and OHR			
Human	Prudential	FOP members with basic and	Not Public information		
Resources	Subscriber List -	optional Prudential life insurance			
	FOP	coverage			

Human	Report of Disabled	Report of disabled dependents	Not Public information
Resources	Dependents		
Human	Retiree	List of County retirees addresses	Internal Use Only
Resources	Addresses	List of Oodiffy Tellices addresses	Internal OSC Only
Human	Retirement Code	Inventory of retirement plan	Not Public Information
Resources	Audit Report	enrollment	Tree abile information
Human	Stress	Inventory of stress management	Data Not Collected
Resources	Management	team activity and incidents	
	Team Activity		
	and Incidents		
Legislative	Montgomery	The Charter defines the duties,	Internal Use Only
Branch	County Council	power, rules, procedures,	_
	Code	structure of local county	
		government, and the rights of	
		voters / citizens. The dataset is the	
Permitting	Construction	index of code.  License to operate a Construction	Internal Use Only
Services	Debris	Debris Reclamation Facility in	Internal OSC Only
	Reclamation	Montgomery County	
	Facility License		
Permitting	Customer	Automated log of customers served	Internal Use Only
Services	Management	at DPS offices. Used to track and	
	System	route customers to proper work	
Permitting	Document	queues.  Contains electronic images and	Internal Use Only
Services	imaging	identifying information for paper	Internal OSC Only
00.7.000		documents that DPS scans and	
		converts to electronic format	
Permitting	Environmental	Dataset to track effort performed in	Internal Use Only
Services	Health Survey	support of HHS.	D / N / O II / I
Permitting	ePlans	Construction and land development	Data Not Collected
Services		plan drawings in electronic format for plans currently being reviewed.	
Permitting	Limited Duration	License required to install a non-	Data Not Collected
Services	Sign Installer	permanent sign that is either	
	License	displayed on private property for	
		more than 30 days, or within the	
		public right-of-way on weekends	
		only or for a 14-day period.	
Permitting	Limited Duration	A limited duration sign permit is	Data Not Collected
Services	Sign Permits	required for a non-permanent sign	
		that is either displayed on private property for more than 30 days, or	
		within the public right-of-way on	
		weekends only or for a 14-day	
		period.	
Permitting	Parking	Dataset to track requests for	Unpublishable Format
Services	Standards	waivers of parking requirements	
	Waiver		
Permitting	Record Plat	Dataset to track DPS processing of	Unpublishable Format
Services		record plats	

Permitting Services	Well & Septic paper files	Well and septic system applications, drawings, permits, notes, etc. for properties with well and/or septic systems.	Duplicate
Police Department	Uniform Crime Reporting	Uniform Crime Reporting Data	Internal Use Only
Procurement	MFD Contracts & Funds Encumbered	Active contracts for Minority, Female, and Disabled (MFD) owned business and funds encumbered	Data Not Collected

# **Appendix F: Dataset Count by Department and Prioritization**

	Currently	Scheduled	FY19 & Beyond		Grand			
Department	Published	FY18	P1	P2	P3	P4	P5	Total
Agriculture	7	0	0	0	0	0	0	7
Board of Elections	3	1	0	0	2	3	11	20
Community Engagement Cluster	1	0	0	2	4	5	2	14
Community Use of Public Facilities	3	0	0	0	1	2	0	6
Consumer Protection	5	1	1	0	2	2	2	13
Correction and Rehabilitation	1	2	0	3	1	6	2	15
County Attorney	3	0	0	0	3	1	0	7
County Executives Office	2	2	1	2	2	0	3	12
Emergency Management & Homeland Security	3	2	0	1	0	1	0	7
Employee Retirement Plans	1	0	0	0	2	5	1	9
Environmental Protection	10	3	0	1	4	2	4	24
Ethics Commission	2	0	0	0	1	0	0	3
Finance	9	2	2	0	4	2	3	22
Fire & Rescue Services	1	0	0	0	2	2	6	11
General Services	1	4	1	3	7	2	1	19
Health & Human Services	6	7	1	5	4	5	0	28
Housing & Community Affairs	3	2	0	0	0	1	0	6
Human Resources	3	8	1	0	1	10	31	54
Human Rights	1	0	0	0	1	0	2	4
Intergovernmental Relations	1	0	0	1	0	2	0	4
Legislative Branch	0	2	1	23	4	1	0	31
Liquor Control	7	0	0	0	0	2	1	10
Management & Budget	15	0	0	0	0	0	1	16
Permitting Services	31	9	1	2	5	5	10	63
Police Department	10	1	0	2	2	0	1	16
Procurement	12	1	1	0	0	0	0	14
Public Information Office	2	0	0	0	0	0	3	5
Public Libraries	9	8	0	0	2	39	3	61
Recreation Department	10	0	0	0	0	0	0	10
Technology Services	71	1	0	0	0	2	32	106
Transportation	8	2	1	5	7	4	2	29
Grand Total	241	58	11	50	61	104	121	646

### Appendix G: openMontgomery Memorandum from CAO



#### OFFICES OF THE COUNTY EXECUTIVE

Isiah Leggett County Executive Timothy L. Firestine Chief Administrative Officer

#### MEMORANDUM

December 4, 2012

TO:

Executive Branch Department and Office Directors

FROM:

Timothy L. Firestine, Chief Administrative Officer

SUBJECT:

"openMontgomery" and Initial Survey of Government Datasets

A responsive and accountable County Government has long been among the County's highest priorities. As many of you already know, we have had much success with accountability systems such as MC311 and CountyStat.

On Wednesday, December 5, 2012, the County Executive will announce the new "openMontgomery" initiative. This is in concert with the open government Bill 23-12 introduced by Councilmember Riemer and approved by the full Council today, December 4, 2012. Together these actions will ensure our open government efforts remain strong and that this County remains on the path to even greater transparency, accessibility, and efficiency in the future.

The openMontgomery initiative includes four programs: accessMontgomery, dataMontgomery, mobileMontgomery, and engageMontgomery. They are designed to work together to leverage recent advancements in digital technology platforms in the areas of open data, social media, and mobile applications. Each program portal offers easier access to services than current platforms.

The dataMontgomery program seeks to open the County's data sets so they can be sorted and used in various ways, including being potentially leveraged in the development of new applications and services by interested parties. The engageMontgomery program includes a new social media platform that can serve as an informal Town Hall and facilitate participation from employees and residents on topics of interest including openMontgomery programs. The mobileMontgomery site offers information on all of the County's mobile websites and applications in one convenient location. The accessMontgomery site provides a single portal of County information presently available on many platforms including the County's new web portal, which supports mobile web pages, language translation, and user interaction.

101 Monroe Street • Rockville, Maryland 20850 240-777-2500 • 240-777-2544 TTY • 240-777-2518 FAX www.montgomerycountymd.gov Executive Branch Department and Office Directors December 4, 2012 Page 2

As envisioned by the County, over time openMontgomery will serve as Montgomery County's "Digital Government" strategy for building a 21st century program and culture to better serve our residents, businesses, employees, and other partners. Additional information about openMontgomery, as well as links to the County's Digital Government Strategy and Roadmap document and the County's new Open Government legislation, can be found online at <a href="http://montgomerycountymd.gov/open/">http://montgomerycountymd.gov/open/</a>.

As you may know, digital government programs in progressive local, state, and federal governments are successfully using open data initiatives to create opportunities. Montgomery County aims to become a leader among county governments by developing a comprehensive Open Data Implementation Plan and systematically publishing all its valuable datasets over time.

To ensure successful development and implementation, I am asking for your full support and cooperation on all aspects of this new initiative.

Soon, through CountyStat, departments and offices will receive a comprehensive survey asking them to inventory all available datasets. This will include guidance on all aspects of data identification, valuation, collection, validation, and publication. In the meantime, by close of business on Friday, January 11, 2013, please respond to this <u>Initial Datasets Survey</u> that is intended to identify a number of high value, high quality, and ready to publish datasets.

If you have any further questions, please contact Fariba Kassiri, Assistant Chief Administrative Officer, at 240-777-2512 or Fariba Kassiri@montgomerycountymd.gov.

Thank you in advance for taking part in this important effort.

TLF:ss

cc: Steve Farber, Council Staff Director

### **Appendix H: Dataset Scoring Methodology and Outreach**

The datasets were individually scored by the Public Information Officer and the manager of CountyStat. The categories, six internally focused and six externally focused, each convey between zero and ten points and are:

Interna	l:
	Is the dataset aligned with the department's core function / Degree to which publishing this data furthers the core mission of the department? (1-10 points)
	Is the dataset a direct or indirect source of a department's Headline Performance Measure(s) and/o Supporting Measure(s)? $(2 = No, 4 = Indirect/Supporting, 6 = Direct/Supporting, 8 = indirect/headline 10 = direct/headline)$
	Will posting the data result in administrative time saved for a department(s)? (i.e. will they be able to stop spending time responding to requests for this particular information?) (Ne = 0, Maybe/Minimal = 5, Yes = 10)
	Is the data already collected and readily accessible so as not to require new or additional business processes? (1 = significant effort, 5 = medium effort, 10 = minimal effort)
	Is the data used across departments and does its publication facilitate collaboration? ( $No = 0$ , $Yes = 5$ )
	Will publishing this dataset enable the retirement of a legacy system or database? ( $No = 0$ , $Yes = 5$ )
Externa	al·
	Is the data typically used when deciding policies that impact residents' quality of life? (Never = 0, Sometimes = 5, Always = 10)
	Will publishing this dataset allow a business or resident to perform a process more efficiently and/or effectively? (Doubtful = 0, Possibly = 5, Certainly = 10)
	Is Montgomery County the only source of the data? (No = 0, Yes = 5)
	Does the data contribute to civic engagement? (Doubtful = 0, Possibly = 5, Certainly = 10)
	Does the data create economic opportunity? (No = 0, Maybe = 5, Yes = 10)

All scoring was conducted in as consistent a manner as possible. The externally focused scoring categories relied heavily on the public input. The internally focused categories looked to the headline measures CountyStat uses to measure departments and the potential operational impact of publishing the dataset. CountyStat facilitated meetings with each department to identify datasets and their internal utility. If a dataset demonstrated its usefulness to the public, government operations or for measuring internal performance, it invariably scored highly. This process was the first of its kind in the country. The scorecard has been requested by other jurisdictions as they embark on their own open data programs.

Will publishing this dataset make the department more accountable and/or responsive by

improving/increasing the public's knowledge of its operation? (No = 0, Yes = 5)

Extensive outreach was conducted to provide all residents an opportunity to inform this process. Two Open Data Town Halls were held (one in Bethesda and one in Germantown) to give residents an opportunity to learn

about dataMontgomery, speak with knowledgeable County staff, and provide their open data priorities. At the same time, a social media campaign was conducted using the hashtag #opendataMC to provide feedback opportunities to residents who could not make it to a live event. Also in the fall and spring targeted workshops were held on several focused topics: public safety data, transit data, and financial transparency data. For these workshops, the County invited focus groups of active residents to provide feedback. For example, the Montgomery County Police Department identified active Neighborhood Watch captains and invited them to participate in a workshop on crime data. For financial transparency, the Montgomery County Civic Federation and the Montgomery County Taxpayers League identified representatives to participate. Finally, representatives from the DTS, our open data portal vendor, and the Chief Innovation Officer conducted a series of outreach presentations at area high schools to educate them on what open data is, how they can use it, and to find out what data is important to them.

Due to the distributed nature of the scoring based on the variety of factors, if there was a consensus that scoring should be changed in a particular category the overall ranking would change little. The value of data stems from a multitude of factors. For a public-sector entity that must respond to internal factors as well as the needs of constituents, these criteria appropriately reflect the value of data.

### **Appendix I: MPIA Response Publishing**

- 1. Assumptions
  - 1.1. Purpose is to publish MPIA responses that have a high data value
  - 1.2. County's MPIA processing no change, remains decentralized
    - 1.2.1. Each department (data owner) receives and responds to requests
    - 1.2.2. Each department follows their own internal processes for compiling, redacting and validating data
  - 1.3. Response to MPIA request may be directing requestor to dataMontgomery
  - 1.4. FOIA requests are treated as MPIA requests
  - 1.5. Only responses to written requests will be posted
- 2. Format data published will be in same format as provided previously (DOC, XLS, PDF, TIFF, JPG, PST, etc.)
- 3. The County publish MPIA responses and MPIA Request Information on dataMontgomery
- 4. General Process
  - 4.1. Department adds a request entry to the MPIA publishing application when the request has been determined to fall under the publishing guidelines under this plan and a response is ready to be posted
  - 4.2. Upon completion of data collection validation process, Department adds files to MPIA publishing application that fulfill the request, enters MPIA Request Information, and sends requestor notice that response is available for download
  - 4.3. Periodically (hourly) an automated process will transfer files and MPIA Request Information to dataMontgomery
- 5. Departmental organizational units that will post MPIA requests and responses
  - 5.1. Community Engagement Cluster (CEC)
  - 5.2. Community Use of Public Facilities (CUPF)
  - 5.3. Consumer Protection (OCP)
  - 5.4. County Council (CCL)
  - 5.5. County Executive's Office (CEX)
  - 5.6. Economic Development (DED)
  - 5.7. Elections (BOE)
  - 5.8. Environmental Protection (DEP)
  - 5.9. Ethics Commission (ECM)
  - 5.10. Finance (FIN)
  - 5.11. General Services (DGS)
  - 5.12. Health & Human Services (HHS) Office of Public Health only
  - 5.13. Housing and Community Affairs (HCA)
  - 5.14. Human Resources (OHR)
  - 5.15. Human Rights (HR)
  - 5.16. Intergovernmental Relations (IGR)
  - 5.17. Liquor Control (LIQ)
  - 5.18. Management and Budget Office (OMB)
  - 5.19. Permitting Services (DPS)
  - 5.20. Public Information (PIO)

- 5.21. Public Libraries (LIB)
- 5.22. Recreation (REC)
- 5.23. Technology Services (DTS)
- 5.24. Transportation (MCDOT)
- 6. Departments / organizational units which historically have sensitive data concerns will participate at a future date.
  - 6.1. Board of Investment Trustees (BIT)
  - 6.2. Correction & Rehabilitation (COR)
  - 6.3. County Attorney's Office (CAT)
  - 6.4. Emergency Management and Homeland Security (OEMHS)
  - 6.5. Health & Human Services (HHS) Other units
  - 6.6. Fire and Rescue Services (FRS)
  - 6.7. Police (POL)
- 7. Per MPIA, data containing the following MUST NOT be published
  - adoption records
  - welfare records
  - letters of reference
  - library circulation records
  - confidential gift to library or museum
  - retirement records
  - certain police records when requested for soliciting or marketing legal services
  - personnel records
  - student records
  - risk based capital records (insurance)
  - certain Maryland Transportation Authority records
  - higher education investment contracts
  - recorded images from automated monitoring systems
  - MVA records containing personal information
  - records pertaining to arrest warrants
  - certain Maryland Transit Administration records
  - Maryland Department of Natural Resources' records containing personal information
  - application for renewable energy credit certification or claims for credits
  - criminal surveillance images
  - medical and psychological information
  - sociological information per adopted regulation
  - commercial information
  - home address/telephone number of public employee
  - financial information of an individual
  - information about security of an information system
  - licensing records
  - records of a transportation contractor's suspected collusive or anticompetitive activity
  - notary publics
  - license application containing social security numbers
  - personal information about a person that maintain an alarm or security system
  - · records of senior citizen activities centers
  - records the disclosure of which the department believes to be contrary to the public interest, because
    disclosure to the general public would constitute an unwarranted invasion of personal privacy

- 8. Other types of requests that will not be published
  - 8.1. Requests limited to persons in interest
  - 8.2. A response to a request, when the response is issued in connection with a court proceeding
  - 8.3. Standard documents already published elsewhere
  - 8.4. Bids, Responses to RFPs
  - 8.5. Requests related to routine business processes, examples:

(Plats, plans, use and occupancy certificates, etc.)

- 9. Types of requests that should be reviewed to include data on dataMontgomery, such as...
  - 9.1. Counts of transactions processed, pending, denied, approved, by type, time period, location, etc.
  - 9.2. Counts records
  - 9.3. Other Counts
- 10. Process
  - 10.1. Request is received by data owner
  - 10.2. Clarify-negotiate data scope requested, if required
  - 10.3. Retrieve, assemble (redact) data
  - 10.4. Attorney review, if required
  - 10.5. If meets criteria,
    - 10.5.1. Post request information on MPIA publishing site
    - 10.5.2. Post response on MPIA publishing site <u>if in the discretion of the records custodian the public interest in posting the response outweighs any privacy interests of the individual(s) involved (e.g. e-mail addresses).</u> Incremental partial responses may be posted, but not required
- 11. MPIA Request Information
  - 11.1. Requestor Name
  - 11.2. Requestor Organization
  - 11.3. Request Description
  - 11.4. Request intake
    - 11.4.1. U.S. Mail
    - 11.4.2. E-mail
    - 11.4.3. Other
  - 11.5. Lead Department
  - 11.6. Data owning Department(s)
  - 11.7. Date Response posted